4 5.2007, 5.5008	(197)	1 ske Marciistie I and Bruinnmann Dim 2004 (Amandaman No. 17) 20	e,		
Date of commencement on gazettal.   Date of commencement on gazettal.     2340   Like Macquerite Local Environmental Plan 2004 (Amendment No 10), GG No 90 of 15.4 bits of commencement on gazettal.     15,7,2007   4502.   Date of commencement of gazettal.     15,7,2007   4502.   Date of commencement on gazettal.     15,7,2007   15,7,20	(318)	4.5.2007, p. 2008.  Date of commencement, on gazettal.  Lake Macquarie Local Environmental Plan 2004 (Amendment No 7). GG No 8:	3 of	Sch 4 Sch 7 Sch 8	Am 2007 (53), Sch I [73]–[98]. Am 2007 (53), Sch I [99] [100]. Am 2007 (197), Sch I [1].
249 Microamachane, an general	(331)	29.6.2007, p 4232.  Date of conumencement, on gazettal.  Lake Macquarie Local Etuvironmental Plan 2004 (Amendment No 10), GG No 9-137, 2007, p 4502.  Date of commencement on general	10 of	Sch I I Dictionary	Ins 2006 (430), Sch 1 [4].  Am 2004 No 55, Sch 2.18; 24.3.20 (258), ct 4; 2006 No 58, Sch 2.26 [ (566), Sch 1 [2]; 2007 (53), Sch 1 [4]
524) 40 82 583) 577 777 able	(366)	Lake Macquarie Local Environmental Plan 2004 (Amendment No 22), GG No 9- 77,72007, p 4870. Date of commencement, on grazelini.	14 of		5.20; 2008 (5), cl 4; 2008 (77), cl 4
583) 583) 59 777 777 abie	(524)	Lake Macquarie Local Environnental Plan 2004 (Amendment No 19). GG No of 26.10.2007, p.8112. Date of commencement, on grazettal.	156		
583) 5) 5) 152) able	No 82	Statute Law (Miscellaneous Provisions) Act (No 2) 2007. Assented to 7.12.2007. Date of countencement of Seli 3, assent, sec 2 (2).			
641) 77) able	(583)	Lake Macquarie Local Environmental Plan 2004 (Amendment No 18). GG No of 7.12.2007, p 9323.  Date of commencement, on gazettal,	081		
5) 152) able	(641)	GG No			
77) 152) able	2008 (5)	Lake Macquarie Local Environmental Plan 2004 (Amendment No 26), GG No 11.1.2008, p 34. Date of commencement, on aszettal.	4 of		
of ame	(77)	Lake Macquarie Local Environmental Plan 2004 (Amendment No 30). GG No 3t 20.3.2008, p 243s. Date of commencement, on gazettal.	g of		
of amen	(152)	Lake Macquarie Local Environmental Plan 2004 (Amendment No 20). GG No 6: 30.5.2008, p 4061. Date of commencement, on gazettal.	1 of		
able	Table of a	nendments			
aple aple	CI 9	Am 2007 (53), Sch 1 [1].			
	Cl 15, table Cl 23	Am 2006 No 58, Sch 2.26 [1]; 2007 (53), Sch 1 [2]–[16]. Am 2007 (53), Sch 1 [17]			
	Cl 24	Am 2007 (53), Sch 1 [18].			
	Cl 26	Am 2007 (53), Sch I [19]-[21].			
	CI 27	Am 2007 (53), Sch 1 [22]-[24].			
	C 33	Am 2007 (55), 5ch 1 [25] [20]. Am 2007 No 82, Sch 3, 15 (11 (2)		·	
	Cl 34	Am 2007 (53), Sch 1 [27]–[31].			
	CI 42A	Ins 2006 (430), Sch 1 [1].			
	5 50	Am 2007 (53), Sch 1 (32].			
	C161	Am 2006 (430), Sch 1 [2].			
	Cl 62	Ins 2008 (152), Sch 1 [1].			
	Sch 1	Am 2005 No 64, Sch 2.29; 2007 (53), Sch 1 [34]-[69].			
7.	Sch 2 Sch 3	Am 2007 (33), Sch 1 [70]-[72]. Am 2006 (430), Sch 1 [3]; 2006 (566), Sch 1 [1]; 2006 (567), cl 4; 2007 (366), Sch 1: 2007 (534), Sch 1 [1]	Sch	400 (4)	

Seb 4 Am 2007 (33), Seb 1 (73)-(98).
Seb 7 Am 2007 (53), Seb 1 (19) (100).
Seb 8 Am 2007 (53), Seb 1 (19) (100).
Seb 9 Am 2007 (53), Seb 1 (14).
Seb 11 Ins 2007 (53), Seb 1 (11).
Seb 11 Ins 2007 (53), Seb 1 (11).
Seb 11 Ins 2007 (53), Seb 1 (10).
Seb 12 (250) Seb 2 (25), Seb 2 (25)

4/06/2008

http://www.legislation.nsw.gov.au/fullhtml/inforce/epi+116+2004+ed+0+N

Page 122 of 122

#### ADVANCE LEGAL SEARCH PTY LIMITED

(ACN 077 067 068) ABN 49 077 067 068

PO Box 149

Yagoona NSW 2199

Telephone:

+612 9754 1590

Mobile:

0412 169 809

Facsimile:

+612 9754 1364

Email: alsearch@optusnet.com.au

31 July 2008

COFFEY ENVIRONMENTS PTY LTD

19 Warabrook Boulevard, WARABROOK NSW 2304

Attention: Emma Coleman

RE:

George Booth Drive,

Edgeworth

Ref: GEOTWARA20544AC Purchase Order: S 19851 ELC

Note 1:

Lot 88 DP 755262

Note 2:

Lot 107 DP 1000408

Note 3:

Lot 17 DP 849003

Note 4:

Lot 6 DP 4647

Note 5:

Lot 7 DP 4647

Note 1:

**Current Search** 

Folio Identifier 88/755262 (attached) Crown Plan 140 - 1367 (attached) Dated 21 July 2008 Registered Proprietor:

HAMMERSMITH MANAGEMENT PTY LIMITED

#### Title Tree Lot 88 DP 755262

Folio Identifier 88/755262

Certificate of Title Volume 122 Folio 47

\*\*\*\*

## **Summary of Proprietors Lot 88 DP 755262**

Year

#### Proprietor

	(Lot 88 DP 755262)
2001 – todate	Hammersmith Management Pty Limited
1989 – 2001	Minister for Education
	(Portion 88 Parish Teralba – Area 2 Acres – CTVol 122 Fol 47)
1870 - 1989	Council of Education

#### Note 2:

#### **Current Search**

Folio Identifier 107/1000408 (attached) DP 1000408 (attached) Dated 21 July 2008 Registered Proprietor: HAMMERSMITH MANAGEMENT PTY LIMITED

#### Title Tree Lot 107 DP 1000408

Folio Identifier 107/1000408

(a) **(b)** Folio Identifier 13/849003 CTitle Volume 8653 Folio 8 Folio Identifier 36/731324 CTitle Volume 8649 Folio 66 Folio Identifier 3/708623 CTitle Volume 8646 Folio 247 CTitle Volume 13482 Folio 189 CTitle Volume 15523 Folio 33 CTitle Volume 14823 Folio 120 \ CTitle Volume 13482 Folio 190 Certificate of Title Volume 12971 Folio 203

Certificate of Title Volume 12236 Folio 151

Certificate of Title Volume 5408 Folio 113

Certificate of Title Volume 2396 Folio 99

#### Summary of Proprietors Lot 107 DP 1000408

Year

#### **Proprietor**

	(Lot 107 DP 1000408)
2000 - todate	Hammersmith Management Pty Limited
1999 – 2000	The Broken Hill Proprietary Company Limited

#### See Notes (a) & (b)

#### Note (a)

(Lot 13 DP 849003)
The Broken Hill Proprietary Company Limited
(Lot 36 DP 731324)
The Broken Hill Proprietary Company Limited
Coal & Allied Operations Pty Limited
(formerly J & A Brown & Abermain Seaham Collieries Limited)
(Lot 3 DP 708623)
J & A Brown & Abermain Seaham Collieries Limited
(Lot 32 DP 253717 – CTVol 13482 Fol 189)
J & A Brown & Abermain Seaham Collieries Limited
(Portions 101 & 46 Parish Teralba and other lands – CTVol 12971
Fol 203)
J & A Brown & Abermain Seaham Collieries Limited
(Portions 101 & 46 Parish Teralba and other lands – CTVol 12236
Fol 151)
J & A Brown & Abermain Seaham Collieries Limited
(Portions 101 & 46 Parish Teralba and other lands – Area 2933
Acres 3 Roods 11 3/4 Perches - CTVol 5408 Fol 113)
J & A Brown & Abermain Seaham Collieries Limited
Caledonian Collieries Limited
(Portions 101 & 46 Parish Teralba and other lands – CTVol 2396
Fol 99)
Caledonian Collieries Limited

#### Note (b)

(Lot 1	4 DP 849003 and other lands – CTVol 8653 Fol 8)
1997 – 1999 The Br	oken Hill Proprietary Company Limited
(Lot 1	4 DP 849003 and other lands – CTVol 8649 Fol 66)
1995 – 1997 The Br	oken Hill Proprietary Company Limited
(Portio	on 46 Parish Teralba and other lands – CTVol 8646 Fol 247)
1994 – 1995 The Br	oken Hill Proprietary Company Limited
(Portio	on 46 Parish Teralba and other lands – CTVol 15523 Fol 33)
1989 – 1994 The Br	oken Hill Proprietary Company Limited
1988 – 1989 Coal &	Allied Operations Pty Limited
(Portio	on 46 Parish Teralba and other lands – CTVol 14823 Fol 120)
1987 – 1988 Coal &	Allied Operations Pty Limited
1982 – 1987 J & A	Brown & Abermain Seaham Collieries Limited
(Portio	on 46 Parish Teralba and other lands – CTVol 13482 Fol 190)
1977 – 1982 J&A	Brown & Abermain Seaham Collieries Limited
(Portio	on 101 & 46 Parish Teralba and other lands – CTVol 12971
Fol 20:	3)
1976 – 1977 J&A	Brown & Abermain Seaham Collieries Limited
(Portio	ons 101 & 46 Parish Teralba and other lands – CTVol 12236
Fol 15	1)
1973 – 1976 J&A	Brown & Abermain Seaham Collieries Limited
(Portio	ons 101 & 46 Parish Teralba and other lands – Area 2933
Acres	3 Roods 11 3/4 Perches - CTVol 5408 Fol 113)
1969 – 1973 J&A	Brown & Abermain Seaham Collieries Limited
1944 – 1969 Caledo	nian Collieries Limited
(Portio	ons 101 & 46 Parish Teralba and other lands – CTVol 2396
Fol 99	
1913 – 1944 Caledo	nian Collieries Limited

Note 3:

#### **Current Search**

Folio Identifier 17/849003 (attached)
DP 849003 (attached)
Dated 21 July 2008
Registered Proprietor:
STATE TRANSIT AUTHORITY OF NEW SOUTH WALES

#### Title Tree Lot 17 DP 849003

Folio Identifier 17/849003

Folio Identifier A/938528

Certificate of Title Volume 12396 Folio 16

Certificate of Title Volume 2484 Folio 79

## **Summary of Proprietors Lot 17 DP 849003**

Year

#### Proprietor

	(Lot 17 DP 849003)
1998 – todate	State Transit Authority of New South Wales
	(Lot A DP 938528)
1995 – 1998	State Transit Authority of New South Wales
1989 – 1995	Urban Transit Authority of New South Wales
	(Lot A DP 938528 – CTVol 12396 Fol 16)
1985 – 1989	Urban Transit Authority of New South Wales
1974 – 1985	Public Transport Commission
	(Part Portion 101 Parish Teralba and other lands - Area 15 Acres
	1 Rood 17 1/4 Perches - CTVol 2484 Fol 79)
1959 – 1974	The Commissioner for Government Transport
1945 – 1959	The Commission for Road Transport and Tramways
1914 – 1945	The Minister for Public Works in the state of New South Wales

Note 4:

#### **Current Search**

Folio Identifier 6/4647 (attached) DP 4647 (attached) Dated 21 July 2008 Registered Proprietor: LAWRENCE JOHN MERNAGH

#### Title Tree Lot 6 DP 4647

Folio Identifier 6/4647

Certificate of Title Volume 1724 Folio 165

\*\*\*\*

## **Summary of Proprietors Lot 6 DP 4647**

Year

#### Proprietor

	(Lot 6 DP 4647)
2001 - todate	Lawrence John Mernagh
1999 – 2001	George Thomas Newton
	Colette Mary Shorthouse
1993 – 1999	Edmund John Nash McDermott
1993 – 1993	John Cook Attwater, solicitor
1989 – 1993	Merle Ellen Gerke, widow
	(Lot 6 DP 4647 – Area 12 Acres 3 Roods 2 1/4 Perches - CTVol 1724
	Fol 165)
1986 – 1989	Merle Ellen Gerke, widow
1966 – 1986	Henry Noel Gerke, crane driver
	Merle Ellen Gerke
1963 – 1966	Alan Edward Williams, contractor
1959 – 1963	Victor James Croft, ice vendor
	Darrell Croft, ice vendor
1958 – 1959	Kevin Athur Unwin, storekeeper
	Clare Unwin
1947 – 1958	Francis Claude Buchanan, miner
1935 – 1947	Maggie Holmer Jefferson, wife of poultry farmer
	Doris Victoria Mary Jefferson, wife of constable
1906 – 1935	Rose Hannah Talbot, wife of miner

#### Note 5:

#### **Current Search**

Folio Identifier 7/4647 (attached) DP 4647 (attached) Dated 21 July 2008 Registered Proprietor: STEPHEN ANDREW KING KATRINA DIANNE KING

#### Title Tree Lot 7 DP 4647

Folio Identifier 7/4647

Certificate of Title Volume 1745 Folio 83

\*\*\*\*

## **Summary of Proprietors Lot 7 DP 4647**

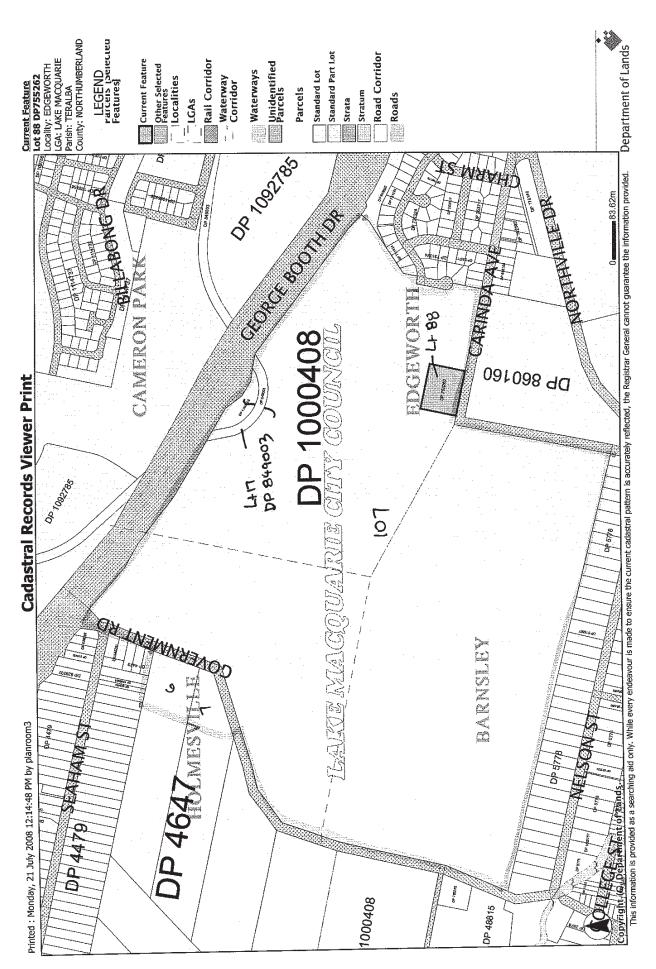
#### Year

#### Proprietor

	(Lot 7 DP 4647)
1993 – todate	Stephen Andrew King
	Katrina Dianne King
1993 – 1993	Esma May Latta, married woma
1989 – 1993	Ruby Constanworth Armstrong, married woman
	Esma May Latta, married woman
	(Lot 7 DP 4647 - Area 12 Acres 1 Roods 23 ¼ Perches - CTVol
	1745 Fol 83)
1969 – 1989	Ruby Constanworth Armstrong, married woman
	Esma May Latta, married woman
1940 – 1969	Esther Turner, wife of poultry farmer
	Mary Ellen Feathers, wife of engineer
1906 – 1940	Mary Ann Elizabeth Gray, wife of gold miner

http://cmet/crv/printPreview.htm

Page 1 of 1



#### **Title Search**

LEAP Legal
An Approved LPI NSW
Information Broker

LAND AND PROPERTY INFORMATION NEW SOUTH WALES - TITLE SEARCH

FOLIO: 88/755262

-----

SEARCH DATE	TIME	EDITION NO	DATE
<del>-</del>			
21/7/2008	9:21 PM	4	24/10/2002

#### LAND

\_\_\_\_

LOT 88 IN DEPOSITED PLAN 755262
AT NORTHVILLE
LOCAL GOVERNMENT AREA LAKE MACQUARIE
PARISH OF TERALBA COUNTY OF NORTHUMBERLAND
(FORMERLY KNOWN AS PORTION 88)
TITLE DIAGRAM CROWN PLAN 140.1367

FIRST SCHEDULE

HAMMERSMITH MANAGEMENT PTY. LIMITED

(R 8786412)

SECOND SCHEDULE (2 NOTIFICATIONS)

1 RESERVATIONS AND CONDITIONS IN THE CROWN GRANT(S)

2 8923448 MORTGAGE TO NATIONAL AUSTRALIA BANK LIMITED

#### NOTATIONS

NOTE: THE CERTIFICATE OF TITLE FOR THIS FOLIO OF THE REGISTER DOES

NOT INCLUDE SECURITY FEATURES INCLUDED ON COMPUTERISED

CERTIFICATES OF TITLE ISSUED FROM 4TH JANUARY, 2004. IT IS

RECOMMENDED THAT STRINGENT PROCESSES ARE ADOPTED IN VERIFYING THE

IDENTITY OF THE PERSON(S) CLAIMING A RIGHT TO DEAL WITH THE LAND

COMPRISED IN THIS FOLIO.

UNREGISTERED DEALINGS: NIL

\*\*\* END OF SEARCH \*\*\*

Coffey - Edgeworth ALSP

#### **Historical Search**

LEAP Legal An Approved LPI NSW Information Broker

LAND AND PROPERTY INFORMATION NEW SOUTH WALES - HISTORICAL SEARCH

SEARCH DATE

21/7/2008 9:28PM

FOLIO: 88/755262

----

First Title(s): VOL 122 FOL 47 Prior Title(s): VOL 122 FOL 47

Recorded 2 22/11/1989	Number  DP755262	Type of Instrument DEPOSITED PLAN	C.T. Issue FOLIO CREATED EDITION 1
20/4/2001	7553597	TRANSFER	EDITION 2
18/7/2002	8786412	REQUEST	EDITION 3
24/10/2002	8923448	MORTGAGE	EDITION 4

\*\*\* END OF SEARCH \*\*\*

Coffey - Edgeworth ALSP

<sup>\*</sup> ANY ENTRIES PRECEDED BY AN ASTERISK DO NOT APPEAR ON THE CURRENT EDITION OF TITLE. WARNING: THE INFORMATION APPEARING UNDER NOTATIONS HAS NOT BEEN FORMALLY RECORDED IN THE REGISTER. ADVANCE LEGAL SEARCH PTY LTD CERTIFES THAT THE INFORMATION CONTAINED IN THIS DOCUMENT HAS BEEN PROVIDED ELECTRONICALLY BY THE RECORDED IN THE REAL PROPERTY ACT, 1900.

Form: 97-01T	TRANSFER /55359/V
Licence: 026CN/0526/96	
Instructions for filling ou this form are available from the Land Titles Offi	NOT CONTIL NAICE DUE
A) LAND TRANSFERRED  Show no more than 20 titl  If appropriate, specify the share or part transferred.	Folio Identifier 88/755262
B) LODGED BY	LTO Box Name, Address or DX and Telephone EDDY & MOLONEY SOLICITORS D.X. 23012 WOOLLAHRA REFERENCE (15 character maximum): ROCHE
	ne consideration of \$60,000.00 ecified above transfers to the transferee an estate in fee simple.
F) TRANSFEREE T	HAMMERSMITH PTY. LIMITED A.C.N. 084 393 644
G)	TENANCY:
G)	TENANCY:
G)  H) We certify this dealing co	
G)  H) We certify this dealing co Signed in my presence by Signature  **Real Content of Market States**  Name of Witness (  5/1294 Western)	TENANCY:  Trect for the purposes of the Real Property Act 1900. DATE  The transferor who is personally known to me.  United Section 125 of the Real Property Act 1900. DATE  United Section 125 of the Education of Such Section Such Section 125 of the Education of Such Section Such
G)  H) We certify this dealing co Signed in my presence by  Signature  **Robert Same Name of Witness (**  5/1294 Western Address**	TENANCY:  Trect for the purposes of the Real Property Act 1900. DATE  The transferor who is personally known to me.  University of Witness  Tenancy:  University of the Real Property Act 1900. DATE  University of Witness  University of the Real Property Act 1900. DATE  University of University of University of University of University of the Minister for Education and Training of Witness  Tenancy:  University of University of University of the Education of Witness  Tenancy:  University of University of University of the Education of Witness  Tenancy:  University of Unive
G)  H) We certify this dealing co Signed in my presence by  Signature  **Name of Witness (**  **S/1294***  **Address**  Signed in my presence b	TENANCY:  Trect for the purposes of the Real Property Act 1900. DATE  The transferor who is personally known to me.  The transferor who is personal transferor who is personal transferor who is personal transferor
G)  H) We certify this dealing consigned in my presence by  Signature  **Name of Witness (**  **S/1294*** **WENTLOOK!**  Address  Signed in my presence b	TENANCY:  Trect for the purposes of the Real Property Act 1900. DATE  The transferor who is personally known to me.
H) We certify this dealing co Signed in my presence by  Signature  Name of Witness (  5/1294 WENTLOTT  Address  Signed in my presence b  Signature  Name of Witness (	TENANCY:  Trect for the purposes of the Real Property Act 1900. DATE  Longitude of Witness  Section 125 of the Education and Training pursuant to Section 125 of the Education of Witness  of Witness  Signed by me Market of Education and Training pursuant to Section 125 of the Education and Training pursuant to Section 125 of the Education of Witness  of Witness  of Witness  of Witness  of Witness  TENANCY:  Longitude Property Act 1900. DATE  Longitude Property Act 190

2-2

22.

CHECKED BY (LTO use)

1

#### Title Search

LEAP Legal
An Approved LPI NSW
Information Broker

LAND AND PROPERTY INFORMATION NEW SOUTH WALES - TITLE SEARCH

FOLIO: 107/1000408

-----

LAND

LOT 107 IN DEPOSITED PLAN 1000408
AT ESTEVILLE
LOCAL GOVERNMENT AREA LAKE MACQUARIE
PARISH OF TERALBA COUNTY OF NORTHUMBERLAND
TITLE DIAGRAM DP1000408

FIRST SCHEDULE

HAMMERSMITH MANAGEMENT PTY LTD

(T 6523380)

SECOND SCHEDULE (9 NOTIFICATIONS)

RESERVATIONS AND CONDITIONS IN THE CROWN GRANT(S)

- 2 EXCEPTING LAND BELOW A DEPTH FROM THE SURFACE OF 15.24 METRES
- 3 J181471 EASEMENT FOR TRANSMISSION LINE AFFECTING THE PART OF THE LAND ABOVE DESCRIBED SHOWN SO BURDENED IN THE TITLE DIAGRAM

7404104 EASEMENT NOW VESTED IN ENERGYAUSTRALIA

- 4 J226443 K775411 RIGHTS TO MINE
- 5 K453732 EASEMENT FOR TRANSMISSION LINE AFFECTING THE PART OF THE LAND ABOVE DESCRIBED SHOWN SO BURDENED IN THE TITLE DIAGRAM

O268489 SHORTLAND ELECTRICITY IS NOW THE REGISTERED PROPRIETOR OF THE EASEMENT

7404104 EASEMENT NOW VESTED IN ENERGYAUSTRALIA

- 6 0287784 COVENANT
- 7 Y7598 COVENANT AFFECTING THE PART SHOWN SO BURDENED IN THE TITLE DIAGRAM.
- 8 5720554 EASEMENT FOR TRANSMISSION LINE 60 METRES WIDE AFFECTING THE SITE DESIGNATED (G) IN THE TITLE DIAGRAM
- 9 8923448 MORTGAGE TO NATIONAL AUSTRALIA BANK LIMITED

#### NOTATIONS

NOTE: THE CERTIFICATE OF TITLE FOR THIS FOLIO OF THE REGISTER DOES NOT INCLUDE SECURITY FEATURES INCLUDED ON COMPUTERISED CERTIFICATES OF TITLE ISSUED FROM 4TH JANUARY, 2004. IT IS RECOMMENDED THAT STRINGENT PROCESSES ARE ADOPTED IN VERIFYING THE IDENTITY OF THE PERSON(S) CLAIMING A RIGHT TO DEAL WITH THE LAND COMPRISED IN THIS FOLIO.

UNREGISTERED DEALINGS: NIL

\*\*\* END OF SEARCH \*\*\*

Coffey - Edgeworth ALSP

<sup>\*</sup> ANY ENTRIES PRECEDED BY AN ASTERISK DO NOT APPEAR ON THE CURRENT EDITION OF TITLE. WARNING: THE INFORMATION APPEARING UNDER NOTATIONS HAS NOT BEEN FORMALLY RECORDED IN THE REGISTER. ADVANCE LEGAL SEARCH PTY LTD CERTIFIES THAT THE INFORMATION CONTAINED IN THIS DOCUMENT HAS BEEN PROVIDED ELECTRONICALLY BY THE REGISTRAR-GENERAL IN ACCORDANCE WITH SECTION 96B(2) OF THE REAL PROPERTY ACT, 1900.

No. 70/102

New Louth Wales.





#### THE COUNCIL OF EDUCATION. GRANT TO

VHCTORIA, by the Grace of God, of the United Kingdom of Great Britain and Areland, Queen, Defender of the Faith, and so forth :-TO AUL to whom these Presents shall come, Greeting:-

HEREAS the Governor of Our Colony of New South Wales, by and with the advice of the Executive Council thereof, in pursuance of the provisions in that behalf contained in the "Crown Lands Alienation Act of 1861," hath reserved and dedicated the Lands hereinafter described as the site for a School House under the control and management of the Couron or Education: Now Know Re, That We, for Ourselves, Our Heirs and Successors, Do Hereny Grant unto The Council or Education, Incorporated by an Act of the Parliament of Our said Colony, made and passed in the Thirtieth Year of Our Reign, intituled "An Act to make provision for Public Education," subject to the Trusts, Conditions, Reservations, and Provisos hereinafter contained, All inat Piece or Parcel of Land in Our said Colony, containing by Admeasurement Wife (CCC).

1	
Parish of Torallia	be the same more or jess, situated in the
<b>.</b>	Coursenous of a front distant on chain Horch from the horth
	Meston come of & Miller Door thoward fred hundred and sight
1	Elens, and bounded thema, on the South by a road on Chair will
	derivering it from hart of that land burning Great few Marine;
88.	on the Clack by a live, luaning Horte four thans, in the Hort
200.00	lay a line, learning West fine chains; and our ten West laya line,
RA 1 Chronide	Swaring South four Manies to the point of communicional.
G Weller's 2560	
$w_{\chi}$	

Scale 4. Chains to an Inch

As per plan in the margin hereof: with all the Rights and Appurtenances what scever thereto belonging: To Mold unto the Council of Education for ever, to and for the uses of the Council of Education, according to the true intent and meaning of the said Act, upon trust to erect and build upon the said land within the period of Mucco — years from the date hereof, and to keep and maintain thereon a Public School within the intent and meaning of the said Act of Parliament or of such other Act for Public Education as may be in force in the said Colony for the time-being: On Condition that the said Council of Education do and shall, in every respect and at all times hereafter, conform to the Government Regulations for the time-being, and to the Laws and Regulations now or hereafter to be in force for the better regulating the Alignment of Streets in Our said Colony, so far as the same may be applicable: And Problett Also, That if the Trusts, Conditions, Reservations, and Provisos herein contained, or any part thereof, be not duly observed and performed by the Council or Education, or if the Council or Education shall cease to use the buildings which may be creeted on the said land as a Public School for the period of three years continuously, then the said Land shall be forfeited, and revert unto Us, Our Heirs and Successors, and these Presents and overy matter and thing herein contained shall cease and determine, and become absolutely void to all intents and purposes: And it shall be lawful for Us, Our Heirs and Successors, by Our Governor for the time being of Our said Colony, or some Person by Them or Him authorized in that behalf, to re-enter upon the said Land, or any part thereof, and the Council or EDUCATION, and all Occupiers thereof, therefrom wholly to remove: In Testimony Endered, We have caused this Our Grant to be Scaled with the Seal of Our said Colony.

WITNESS Our Right Trusty and Well-beloved Cousin and Councillor, Schenest Richard, EARL OF BELMORE, Our Governor and Commander-in-Chief of Our Colony of NEW SOUTH WALES, at Government House, Sydney, in New South WALES of oresaid, this.

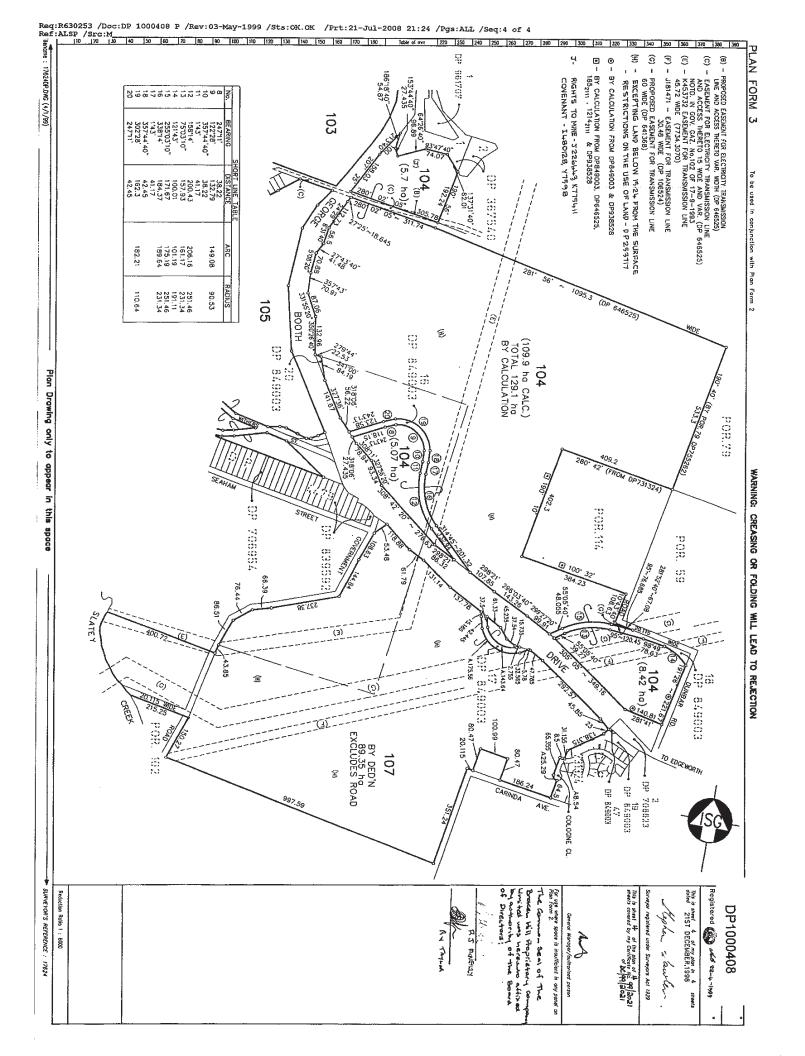
in the World forcelle Year of Our Reign; and in the Year of Our Lord One thousand eight hundred and seventy.

Jb022100

\*ker:yrab \arc:W

ERGG: RE30244 \DOG:CI 00122-047 CT /Rev:15-Mar-2008 /Sts:NO.OK

RECORDED and ENROLLED in the Registrar General's Office, at Sydney, New South Wales, this day of 167 1 2 187/:



Req:R630866 /Doc:DL 6523380 /Rev:04-Feb-2000 /Sts:NO.OK /Prt:22-Jul-2008 09:13 /Pgs:ALL /Seq:1 of 23380				
Form: 97-01T Licence: 026CN/0526/96	W	TRANSFER New South Wales Real Property Act 1900		
Instructions for filling out this form are available from the Land Titles Office		Revenue use only	NEW SOUTH WALES DUTY 31-01-2000 0000219927-001 SECTION 18(2) DUTY \$ \$\$\$\$	
			DUTY \$ 非常常常在本来的未完全。00	
(A) LAND TRANSFERRED Show no more than 20 titles. If appropriate, specify the share or part transferred.	107/1000408			
(B) LODGED BY	LTO Box	Name, Address or DX and Teleph	one	
•		is of a see a secret may f	MESTGARTH	
		03.352 - 149 <b>85</b> <b>888</b> 8	227 12 Wd	
•		REFERENCE (15 character maxis	3 37 2 5 4 5 mum): JMF4 <del>4AMM0388-BHP 5/972566/0</del> 1	
(C) TRANSFEROR THE BRO	KEN HILL PROPR	IETARY COMPANY LIMITED A	CN 004 028 077	
(D) acknowledges receipt of the	consideration of \$1,	000,000		
and as regards the land specified above transfers to the transferee an estate in fee simple.  (E) Encumbrances (if applicable) 1. 2. 3.				
(F) TRANSFEREE T TS (\$713 LGA) TW	HAMMERSMI	TH MANAGEMENT PTY LTD A	CN 084 393 644	
(G) (Sheriff)	TENANOTE		(hilly the same of	
• •		of the Real Property Act 1900. DA	ATE A STATE OF THE	
Signed in my presence by the transferor who is personally known to me.  The Common Seal of The Broken				
Signature of Witness was affixed by authority of the Board of Directors:				
Name of Witness (BLOCK/LETTE/CS)				
Address of Witness Secretary Director Signature Production				
ROVALD JOHN				
Signed in my presence by the transferee who is personally known to me.				
_	Signature of Witness  See Annexure "A"  Lynnally Witness  Line Witness			
Name of Witness (BI	4.04.04.44.44.0000000000000000000000000	***************************************	Signature of Transferee	
Address of	Witness		n the transferee's behalf by a solicitor or licensed ow the signatory's full name in block letters.	
		Page 1 of 1	CHECKED BY (LTO use)	
		-	·	

Req:R630866 /Doc:DL 6523380 /Rev:04-Feb-2000 /Sts:NO.OK /Prt:22-Jul-2008 09:13 /Pgs:ALL /Seq:2 of 2 Ref:ALSP /Src:M

Name of Company Secretary/Director (print)

BETWEEN THE BROKEN HILL PROPRIETARY COMPANY LIMITED AND HAMMERSMITH MANAGEMENT PTY LIMITED IN RESPECT OF THE LAND CONTAINED IN FOLIO IDENTIFIER 107/1000408

THE COMMON SEAL of HAMMERSMITH MANAGEMENT PTY LIMITED is affixed in the presence of:

Jeau

Company Secretary/Director

Director

Name of Director (print)

THIS IS THE ANNEXURE MARKED "A" REFERRED TO IN THE TRANSFER

#### **Historical Search**

LEAP Legal An Approved LPI NSW Information Broker

LAND AND PROPERTY INFORMATION NEW SOUTH WALES - HISTORICAL SEARCH

SEARCH DATE

21/7/2008 9:34PM

FOLIO: 107/1000408

\_\_\_\_

First Title(s): VOL 1085 FOL 165 VOL 1085 FOL 161 Prior Title(s): 13/849003 VOL 8653 FOL 8

Recorded	Number	Type of Instrument	C.T. Issue
30/4/1999	DP1000408	DEPOSITED PLAN	FOLIO CREATED CT NOT ISSUED
6/5/1999	5720554	GRANT OF EASEMENT	EDITION 1
13/5/1999	5820071	DEPARTMENTAL DEALING	
31/5/1999	5864172	DEPARTMENTAL DEALING	EDITION 2
31/1/2000	6523380	TRANSFER	EDITION 3
13/3/2001	7404104	REQUEST	
24/10/2002	8923448	MORTGAGE	EDITION 4
3/12/2003	AA85973	REQUEST	

\*\*\* END OF SEARCH \*\*\*

Coffey - Edgeworth ALSP

<sup>\*</sup> ANY ENTRIES PRECEDED BY AN ASTERISK DO NOT APPEAR ON THE CURRENT EDITION OF TITLE. WARNING: THE INFORMATION APPEARING UNDER NOTATIONS HAS NOT BEEN FORMALLY RECORDED IN THE REGISTER. ADVANCE LEGAL SEARCH PTY LTD CERTIFES THAT THE INFORMATION CONTAINED IN THIS DOCUMENT HAS BEEN PROVIDED ELECTRONICALLY BY THE REGISTRAR-GENERAL IN ACCORDANCE WITH SECTION 96B(2) OF THE REAL PROPERTY ACT, 1900.

#### **Historical Search**

LEAP Legal
An Approved LPI NSW
Information Broker

LAND AND PROPERTY INFORMATION NEW SOUTH WALES - HISTORICAL SEARCH

SEARCH DATE

21/7/2008 9:36PM

FOLIO: 13/849003

----

First Title(s): VOL 1085 FOL 165

Prior Title(s): 36/731324

Recorded	Number	Type of Instrument	C.T. Issue
11/5/1995	DP849003	DEPOSITED PLAN	LOT RECORDED FOLIO NOT CREATED
22/8/1995	0287784	TRANSFER	FOLIO CREATED EDITION 1
28/9/1995	0570529	DEPARTMENTAL DEALING	
28/7/1998	5093983	REQUEST	
27/8/1998 27/8/1998 27/8/1998 27/8/1998 27/8/1998	5168394 5168395 5168396 5168397 5168398	REQUEST REQUEST REQUEST REQUEST REQUEST	EDITION 2
13/1/1999	5522755	DEPARTMENTAL DEALING	
30/4/1999	DP1000408	DEPOSITED PLAN	FOLIO CANCELLED

\*\*\* END OF SEARCH \*\*\*

Coffey - Edgeworth ALSP

<sup>\*</sup> ANY ENTRIES PRECEDED BY AN ASTERISK DO NOT APPEAR ON THE CURRENT EDITION OF TITLE. WARNING: THE INFORMATION APPEARING UNDER NOTATIONS HAS NOT BEEN FORMALLY RECORDED IN THE REGISTER. ADVANCE LEGAL SEARCH PTY LTD CERTIFES THAT THE INFORMATION CONTAINED IN THIS DOCUMENT HAS BEEN PROVIDED ELECTRONICALLY BY THE REGISTRAR-GENERAL IN ACCORDANCE WITH SECTION 96B(2) OF THE REAL PROPERTY ACT, 1900.

#### **Historical Search**

LEAP Legal An Approved LPI NSW Information Broker

LAND AND PROPERTY INFORMATION NEW SOUTH WALES - HISTORICAL SEARCH

SEARCH DATE

21/7/2008 9:36PM

FOLIO: 36/731324

-----

First Title(s): VOL 1085 FOL 165

Prior Title(s): 3/708623

Recorded	Number	Type of Instrument	C.T. Issue
12/3/1986	DP731324	DEPOSITED PLAN	FOLIO CREATED EDITION 1
11/8/1988	DP641368	DEPOSITED PLAN	
27/4/1989	Y7598	TRANSFER	EDITION 2
1/3/1990 1/3/1990	Y559045 Y559046	TRANSFER TRANSFER	
2/3/1990 2/3/1990	Y559048 Y559049	TRANSFER TRANSFER	
5/3/1990 5/3/1990	Y559050 Y559051	TRANSFER TRANSFER	,
6/3/1990 6/3/1990	Y559047 Y559052	TRANSFER TRANSFER	EDITION 3
9/5/1995	DP265100	DEPOSITED PLAN	
11/5/1995	DP849003	DEPOSITED PLAN	
1/6/1995	0268489	REQUEST	
5/6/1995	0272535	REQUEST	
22/8/1995	0287784	TRANSFER	FOLIO CANCELLED
15/9/1999	6199707	DEPARTMENTAL DEALING	

\*\*\* END OF SEARCH \*\*\*

Coffey - Edgeworth ALSP

<sup>\*</sup> ANY ENTRIES PRECEDED BY AN ASTERISK DO NOT APPEAR ON THE CURRENT EDITION OF TITLE. WARNING: THE INFORMATION APPEARING UNDER NOTATIONS HAS NOT BEEN FORMALLY RECORDED IN THE REGISTER. ADVANCE LEGAL SEARCH PTY LTD CERTIFES THAT THE INFORMATION CONTAINED IN THIS DOCUMENT HAS BEEN PROVIDED ELECTRONICALLY BY THE REGISTRAR-GENERAL IN ACCORDANCE WITH SECTION 96B(2) OF THE REAL PROPERTY ACT, 1900.

#### **Historical Search**

LEAP Legal An Approved LPI NSW Information Broker

LAND AND PROPERTY INFORMATION NEW SOUTH WALES - HISTORICAL SEARCH

SEARCH DATE

21/7/2008 9:37PM

FOLIO: 3/708623

-----

First Title(s): VOL 1085 FOL 165 Prior Title(s): VOL 13482 FOL 189

C.T. Issue
----FOLIO CREATED
EDITION 1

17/3/1986 DP731324

DEPOSITED PLAN

FOLIO CANCELLED RESIDUE REMAINS

\*\*\* END OF SEARCH \*\*\*

Coffey - Edgeworth ALSP

Related 24APR 198	TRANSFER  (INCLUDING EASEMENT/COVENANTS)		
3.25 3	REAL PROPERTY ACT, 1900 \$ 44'11 A		
	(See Instructions for Completion on back of form)  1-ASID being transferred		
DESCRIPTION OF LAND	Terrent Title Reference If Part Only, Delete Whole and Give Datelts Location		
Note (n)	SEE ANNEXURE "A" AFTACHED WHOLE County = Northumberland Parish - Teralba		
TENEMENT3	Serviont Tensment (Land burdened by essement) Pominant Tenement (Land benefited by essement)		
PANEL Note (b) This ound size to be completed for coverents by tractions	Torrans Title Reference Torrans Title Reference Torrans Title Reference Torrans Title Reference		
TRANSFEROR Note (e)	COAL & ALLIED OPERATIONS PTY LIMITED (formerly known as J.A. BROWN ABERMAIN SEAHAM COLLIERIES LIMITED) of 1 Alfred Street, Sydney		
Note (d)	(the abovenamed TRANSFEROR) hereby asknowledges receipt of the consideration of \$ 1,500,000,000  and transfers an estate in fee simple in the land being transferred above described to the TRANSFEREE  . owice Use ONC.		
Note (c)	THE BROKEN HILL PROPRIETARY COMPANY LIMITED of 140 William Street, Melbourns		
TENANCY Note (e)	as foint tensore/tensate in comman		
PRIOR ENCUMBRANCES Noto (f) Noto (g)	Subject to the following PRIOR ENCUMERANCES 1		
Note (g)	AND the TRANSFEREE COVENANTS with the TRANSFEROR as not cut in schedule three horses  DATE OF TRANSFER COVENANTS with the TRANSFEROR as not cut in schedule three horses  DATE OF TRANSFER COVENANTS with the TRANSFEROR as not cut in schedule three horses  DATE OF TRANSFEREE COVENANTS with the TRANSFEROR as not cut in schedule three horses  DATE OF TRANSFEREE COVENANTS with the TRANSFEROR as not cut in schedule three horses  DATE OF TRANSFEREE COVENANTS with the TRANSFEROR as not cut in schedule three horses  DATE OF TRANSFEREE COVENANTS with the TRANSFEROR as not cut in schedule three horses  DATE OF TRANSFEREE COVENANTS with the TRANSFEROR as not cut in schedule three horses  DATE OF TRANSFEREE COVENANTS with the TRANSFEROR as not cut in schedule three horses  DATE OF TRANSFEREE COVENANTS with the TRANSFEROR as not cut in schedule three horses  DATE OF TRANSFEREE COVENANTS with the TRANSFEROR as not cut in schedule three horses  DATE OF TRANSFEREE COVENANTS with the TRANSFEROR as not cut in schedule three horses  DATE OF TRANSFEREE COVENANTS with the TRANSFEROR as not cut in schedule three horses  DATE OF TRANSFEREE COVENANTS with the TRANSFEROR as not cut in schedule three horses  DATE OF TRANSFEREE COVENANTS with the TRANSFEROR as not cut in schedule three horses  DATE OF TRANSFEREE COVENANTS with the TRANSFEROR as not cut in schedule three horses  DATE OF TRANSFEREE COVENANTS with the TRANSFEROR as not cut in schedule three horses  DATE OF TRANSFEREE COVENANTS with the TRANSFEROR as not cut in schedule three horses  DATE OF TRANSFEREE COVENANTS with the TRANSFEROR as not cut in schedule three horses  DATE OF TRANSFEREE COVENANTS with the TRANSFEROR as not cut in schedule three horses  DATE OF TRANSFEREE COVENANTS with the TRANSFEROR as not cut in schedule three horses  DATE OF TRANSFEREE COVENANTS with the TRANSFEROR as not cut in schedule three horses  DATE OF TRANSFEREE COVENANTS with the TRANSFEROR as not cut in schedule three horses  DATE OF TRANSFEREE COVENANTS with the TRANSFEROR as not cut in schedule		
EXECUTION Note (h)	CHECOMMON JEAL OF GOAL 6 ALLIED OPERATIONS PTY.)  OPERATIONS DUVING LINE OF ALLIED LAW HER OF ALLIED OPERATIONS PTY.)  Affixed in accordance with its by Order of the Board of Directors in the presence of th		
Note (fi)	Signed in my presence by the Transferse who is personally possess to me		
Notes (I) and (I)	BLAKE DAWSON WALDRON or DOCUMENTS to L.  BLAKE DAWSON WALDRON or DOCUMENTS to L.  BLAKE DAWSON WALDRON  TO OTHER HOPENS OF DOCUMENTS TO L.  Produced by Produced b		
	-  "15% Mark		
OTEICE RZE ONFA	Delivery Box, Number  Extra Fee Checked REGISTERED - 17  27 APR 1989  C7:  7.38 N  27. C		

Req:R661343 /Doc:DL Y007598 /Rev:23-Jan-1998 /Sts:OK.OK /Prt:29-Jul-2008 07:53 /Pgs:ALL /Seq:2 of 5 Ref:ALSP /Src:M EP 13A SCHEDULE ONE HEREINBEFÖRE REFERRED TO · The Transferor hereby grants/reserves--SCHEDULE TWO HEREINBEFORE REFERRED TO

```
PARISH
                                                  C/T VOL. 12715 FOL. 174
      TERALBA
                                                  C/T VOL 10571 FOL. 112
      TERALBA
                                                  C/T VOL . 9449 FOL. 95 .
      TERALDA
                                                  C/T VOL. /12236 VOL. 245
      TERALDA
                                                  d/m VOL .. 12236 POL. 245
      TERALDA
                                                  C/T VOL . 12236 FOL. 245
      TERALBA
                                                  C/T YOL . 12236 FOL. 245;
      TERALBA
                                                 V FOLIO IDENTY NO. 20/771982
      TERALBA
                                                 VFOLIO IDENT NO. 1/772889
      TERALDA
                                                  C/T YOU, 13526 FOJ., 92
      TERALBA
                                                 - C/T VOL. 12236 FOL. 244
      TERALBA
                                                  C/T_VOL. 6679-FOLT 246
     . Teralba
                                                  C/T VOL. 10363 FOL. 121 - 2/42374
      TERALDA
                                                  C/T VOL. A226 FOL. 167
      TERALDA
                                                √ C/T VOL . 1226 FOL. 163
      TERALBA
                                                  C/T YOL . 12236 POL. 246
      TERALBA
                                                - C/T VOL. 1597 POL. 238
      TERALBA
                                                  C/T YOU 12236 FOL. 177
      TERALBA
                                                  C/T YOL, 1296 FOL, 51-
      TERALBA
                                                  C/T YOL: 7296 FOL: 50-
      TERALBA
                                                  C/T VOL 7423 FOL. 45
      TERALBA
                                                  C/T VOL. 1213 FOL. 223
      TERALDA
                                                  C/F VOL. X1232 FOL. 249- 3/1/539220
      TERALDA
                                                  C/T VOL. 12236 FOL. 240
      TERALBA
                                                  C/T VOL 12236 FOL, 241
      TERALBA
                                                  C/T VOL. 12278 FOL. 206 - 3/244732
      TERALBA
                                                   C/T YOL. 22275 FOL. 207 --
      TERALBA
                                                  C/T VOL. 12275 FOL. 208 -5/244732
      TERALBA
                                                 C/T VOL . 10:4 FOL. 224
      TERALBA
                                                   C/T VOL. 1063 FOL. 75
      TERALBA
                                                   C/T VOL 1064 FOL. 138
      TERALBA
                                                  C/T VOL. 1064 FOL, 139
      PERALBA
                                                   c/g vol. 2500 FOL. 248 ....
      FERALBA
                                                   C/T VOL. 23943 FOL. 83
      i tralba
                                                   c/w VOL ~13943 FOL. 82
      TERALBA
                                                   C/T VOL. 13602 FOL. 70 _ 982/58970
      TERALBA
                                                   C/T YOL. 22236 FOL. 168
      TERALBA
                                                   C/T YOL 15323 FOL. 33
      TERALBA
                                                 - IDENT NO 36/731324
      TERALBA
                                                   C/T YOL 15469 FOL. 12
      TERALBA
                                                 . C/T YOU 4368 FOL. 1735
      TERALBA
                                                 , POLD IDENT: NO 2/74954
      TERALBA
      THE COMMON SEAL OF COAL & ALLIED THE COMMON SEAL OF COAL
                                         & ALLIED OPERATIONS PTY.
      OPERATIONS PTY. LIMITED WAS
      hereunto affixed in accordance
                                        LIMITED was hereto affixed
      with its Articles of Association
                                         by Order of the Board of
THE BROKES WILL PROPRIETHRY CHAPAN,
                                         Directors in the presence of- )
                , Klesac
                SECULTARY
       c unenny
```

FF 13A

#### SCHEDULE THRUE HEREINBEFORE REFERRED TO

Notes (n) and (f)

The Transferce hereby covenants with the Transferor so as to bind the Transferoe and its personal representatives and assigns as well as the land hereby transferred and successive owners thereof <u>DOES HEREBY COVENANT</u> with the Transferor its assigns and successors that:

During the ownership of any adjoining land by the Cransferor its assigns and successors other than purchasers on sale no fence shall be erected on the land hereby transferred to divide it from any such adjoining land without the consent of the Transferor its assigns and successors but such consent shall not be withhold in respect of any fence exceted without expense to the Transferor its assigns and successors as aforesaid and in favour of any person dealing with the Transferce or successive owners such consent shall be deemed to have been given in respect of any fence for the time being erected,

#### AND IT IS HEREBY AGREED AND DECLARED that:-

- (i) The land to which the benefit of the foregoing covenants are intended to be appurtenant is each and every lot adjoining the land hereby transferred and of which the Transferor is the registered proprietor on the date hereo;
- (ii) the land which is subject to the burden of the aforesaid covenants is the land hereby transferred; and
- (iii) the person by whom the foregoing covenants may be released varied or modified is the Transferor and any release, variation or modification of the foregoing covenants shall be made and done in all respects and the cost and expense of the person or persons requesting same.

THE COMMON SEAL OF COAL & ALLIED OPERATIONS PTY LIMITED was hereunto affixed in accordance with its hetisles of Association.

THE COMMON SEAL OF THE BROKEN
HILL PROPRIETARY COMPANY LIMITED
WAS DETENDED ACTIVED IN ACCORDANCE
WITH THE ARTHUR DEPOND BY AUTHORY
OF THE PORCE OF ACCORDANCE
OF THE PORCE OF ACCORDANCE

BIRBOTOR

CERRETIANT

The COMMON SEAL of COAL )
& ALLIED OPERATIONS PTY. )
LIMITED was hereto affixed )
by Order of the Board of )
Directors in the presence of-)

belannan

(For continuation of SCHEDULE(S) 106 ARREXUPA(S) herato)

Ref:ALSP /Src:M,

RP 13A

#### INSTRUCTIONS FOR COMPLETION

This form is only to be used for the transfer of land together with the granting or reservation of estaments and/or the creation of sestrictive covenants. For other transfers use forms fir 13, fir 135, fir 135,

This dealing should be marked by the Commissioner of Stamp Duties before lodgment at the Registrar General's Office.

Typeworking and handwriting should be clear, legible and in permanent black non-copying ink.

Alterations are not to be made by existers; the words rejected are to be ruled through and initialled by the parties to the dealing.

If the space provided is insufficient, additional singets of the same size and quality of paper and having the same margine as this form should be used. Each additional sheet must be identified as an amescure and algored by the parties and the attesting witnesses.

Registered mortragees, chargest and lesses of the servient tenement should consent to any grant or reservation of easement; otherwise the mortrage, charge or lesse should be noted in the memorandum of prior encumbrance.

The algorithms of the parties and the situating wilmesses should appear below the fast provision in the fast completed schedule,

Rala us all blanks.

The following instructions relate to the tide notes on the form.

- (a) Description of land.

  - (12) LOCATION.—Interes the justily clears on the Optilicate of HisloCrown Quant, ago at Challers. If the Iquality is mot shown; intert the Farbh and County, ad. Ph. Limd. Q. Co. Nova.
- (b) Tenement panel, Insert the current Felic Identifier or Volume and Folic of the Certificate of Title/Crown Grant for both the servicet and domina) tenements of the extendents, e.g., 135/5P 2345 or Vol. 8514 Fol. 126. Sc. This panel is also to be completed for covernants by the transferor.
- (c) Show the full name, address and occupation or description.
- (d) If the ortate being transferred is a lesser estate then an estate in fee simples delete "fee simple" and insert appropriate estate.
- (d) Daleta II only one transferse, if more than one transferse, delote olther "joint tenants" or "tenants in common", and, if the transferses hold as tenants in common, state the chartes in which they hold.
- (f) in the memorandum of prior encumbrances, state only the registered number of any mortgage, charge or lease (except where the consent of the mortgages, charges or lease is furnished) and of any writ recorded in the Register.
- (g) Belote whichever words are inappropriate.
- (h) Execution.
  - SAFFRALLY

    (ii) The explicate of corrections procedure analysis of the processor of the state of the processor of the state of the stat
  - ATTORNEY

    [10] If the transfer is accessed by an entropy the attorney of the standard private and control of the attorney of the standard private and the standard private
  - ANTHORITY (by it the transfer is executed purposed by no netherly (wher then epuched in (iii)) the form of execution even indicate the states in the execution is accordance with the Composition. The condense with the Arthough is executed by a corporation which the form of execution checkle include a statement that the seal has been properly effect, by a condense with the Arthough is preceded by a corporation. The property states in smilling of the seal part states his smilling for the seal has been properly effect, and accordance with the Arthough its property in the corporation. The corporation is accordance with the Arthough its seal has been properly effect, and accordance with the Arthough its property is the corporation.
- (i) Interesting names, postal address, Document Exchange reference, telephone number and delivery box number of the lodging party.
- (f) The ledging party is to complete the LOCATION OF DOCUMENTS panel. Place a blok in the appropriate how as indicate the whereabouts of the Carolfeste of Title. Use, in as above visco form, other decominists ledged, e.g., seek, dee, for extension, puts for probate, Life for justing of similarization, &c.
- (k) State the esture of the eastment (see, e.g., section 181A of the Conveyanting Act, 1919) and accurately describe the site of the eastment. The grant or reservation of satement (other than an eastment in grow) must comply with section 88 of the Conveyanting Act, 1919. If not applicable, rule through this space.
- (i) Aminimures should be of the same size and quality of paper and have the same margins as the transfer form. Each such annexure miss be identified as an annexure and signed by the parties and the attesting witnesses. Any plan annexed should comply with regulation 37 of the Real Property Act regulations, 1970.
- (m) This space is provided for any restrictive covenant by the transferor (which must comply with section 88 of the Conveyanting Act, 1919). If not applicable, rule through this space.
- (a) This space is provided for any restrictive coverage by the transferse (which must comply with section 69 of the Conveyancing Act, 1919). If not applicable, rule through this space.

PROP FIRST SCHEDULE DIRECTIONS

NO OF NAMES

AND COLO IDENTIFIES

SECOND SCHEDULE & STREE DIRECTIONS

DETAILS

DETAILS

MASSES No WEST, DOWNSHAPPY PRINTERS

/Do	oc:DL 0287784 /Rev:20-0ct-1997 /	Sts:OK.OK /Prt:29-Jul-2008 07:54 /Pgs:ALL /Seq:1 of 7
re:r	97-617	TRANSFER Real Property Act, 1900 287784 D
		Office of State Revenue tag only  N3
(A)	LAND TRANSFERRED  Show no more than 20 References to Title. If appropriate, specify the share transferred.	see annexure "A" hereto
(B)	LODGED BY	L.T.O. Box Name, Address or DX and Telephone
		THOMAS KENYOTE A  DX 4.85 SYCRE Y  PHONE. (02) 250 1763  REFERENCE (max. 15 characters): 13 - 25773
(C)	TRANSFEROR	THE BROKEN HILL PROPRIETARY COMPANY LIMITED
D) E)	and as regards the land specified above to subject to the following ENCUMBRANCE:	n ofEIGHT HUNDRED & EIGHTY THOUSAND DOLLARS (\$880,999,99) ansfers to the Transferce an estate in fee simple
F)	TRANSFEREE T TS	S AND TRAFFIC AUTHORITY OF NEW SOUTH WALES
G)	<u> </u>	X h a. 199x
ŧŋ	We certify this dealing correct for the pur Signed in my presence by the Transferor v THE COMMON SEAL OF THE BROKE COMPANY LIMITED was hereunted of the Directors in the presence of Winners	who is personally known to me. EN HILL PROPRIETARY ) o affixed by authority)
	Manufol Witness SLOCK LETTE  Address of Witness	Director Gignuture of Transferry

Signed in my presence by the Transferee who is personally known to me.

Signature of Witness Name of Witness [BLOCK LETTERS]

Address of Witness

folicitor for Signature of Transferce B. M. BLAKEMORE.

instructions for filling out this form are available from the land titles office

CHECKED BY (office use only)

Ausdoc Commercial and Law Stationers 1991

C+ 0619

"A"

## THIS IS THE ANNEXURE A REFERRED TO IN THE TRANSFER BETWEEN THE BROKEN HILL PROPRIETARY COMPANY LIMITED as Transferor AND ROADS AND TRAFFIC AUTHORITY OF NEW SOUTH WALES as Transferee.

Lots 3, 4, 5, 8, 9 and 10 DP849005

being part of the land in Certificate of Title Volume 8646 Folio 247

Lots 22, 25, 27, 28 and 46 DP849003

being part of the land in Certificate of Title Volume 8646 Folio 247

AND

Lots 21, 24, 26, 29, 30, 33, 34, 37, 38, 42, 43 and 44 DP849003 being part of the land in Folio Identifier 36/731324

Lann

#### uBu

# THIS IS THE ANNEXURE B REFERRED TO IN THE TRANSFER BETWEEN THE BROKEN HILL PROPRIETARY COMPANY LIMITED as Transferor AND ROADS AND TRAFFIC AUTHORITY OF NEW SOUTH WALES as Transferce.

The Transferor does hereby for the benefit of that land referred to as the "Dominant Tenement (Land Benefited)" in the Schedule hereto (hereinafter called "the dominant tenement") covenant with the Transferee (in this covenant called "the Authority") and with the Council of the City of Lake Macquarie and so as to bind and burden that land referred to as the "Servient Tenement (Land Burdened)" in the Schedule hereto (hereinafter called "the servient tenement") that the Transferor will not without the written consent of the Authority (which consent may be revoked at any time by the Authority at its discretion and without compensation) construct or allow to be constructed on the servient tenement any means of access to or from the dominant tenement or use or allow to be used the servient tenement as a means of access to or from the dominant tenement except in the following manner and approximate locations:-

(i) Access will be available across the Eastern boundary of Lot 5 in DP849005 which bears 207.25 and between the points 20m apart which bear 207.25 and distant 20m and 40m from the Southern end of the boundary line.

Such access is to be in connection with a proposed subdivision of the adjoining land and such access is to be constructed at no cost to the Transferee and in accordance with responsible traffic management principles and guidelines and with the consent of the Council of Lake Macquarie with respect of the development of future subdivision access roads.

(ii) Access will be available across the Eastern boundary of Lot 21 in DP849003 which bears 207.43 40 and between the points 20m apart which bear 207.43 40 and distant 0m and 20m from the Northern end of the boundary line.

Such access shall be permitted under the Controlled Access Road boundaries by grade separated underpass as already constructed under the road structure.

(iii) Access will be available across the Western boundary of Lot 21 in DP849003 which bears 3.26 20 and between the points 20m apart which bear 3.26 20 and distant 12m and 32m from the Northern end of the boundary line.

Such access shall be permitted under the Controlled Access Road boundaries by grade separated underpass as already constructed under the road structure.

kanne

#### Page 2.

(iv) Access will be available across the Northern boundary of Lot 34 in DP849003 which bears 116.03 40 and between the points 20m apart which bear 296.03 40 and distant 0m and 20m from the Eastern end of the boundary line.

Such access shall be under the Controlled Access Road structure by grade separated pedestrian and bicycle underpass and such access will only be available at the time when that section of George Booth Drive is reconstructed to a level which would allow the required standard of underpass to be constructed.

(v) Access will be available across the Southern boundary of Lot 33 in DP849003 which bears 321.30 40 and between the points 20m apart which bear 321.30 40 and distant 0m and 22m from the Eastern end of the boundary line.

Such access shall be under the Controlled Access Road structure by grade separated pedestrian and bicycle underpass and such access will only be available at the time when that section of George Booth Drive is reconstructed to a level which would allow the required standard of underpass to be constructed.

(vi) Access will be available across the Northern boundary of Lot 37 in DP849003 which bears 125.05 and between the points 20m apart which bear 305.05 and distant 200m and 220m from the Eastern end of the boundary line.

Such access is to be in connection with a proposed subdivision of the adjoining land and such access is to be constructed at no cost to the Transferee and in accordance with responsible traffic management principles and guidelines and with the consent of the Council of Lake Macquarie with respect of the development of future subdivision access roads.

(vii) Access will be available across the Southern boundary of Lot 38 in DP849003 which bears 305.03 40 and between the points 20m apart which bear 305.03 40 and distant 215m and 235m from the Eastern end of the boundary line.

Such access is to be in connection with a proposed subdivision of the adjoining land and such access is to be constructed at no cost to the Transferee and in accordance with responsible traffic management principles and guidelines and with the consent of the Council of Lake Macquarie with respect of the development of future subdivision access roads.

AND it is hereby declared that the restriction imposed by this covenant shall cease to apply if the dominant tenement after having been declared a Controlled Access Road or Freeway under the provisions of the Roads Act 1993 thereafter ceases to be such a Controlled Access Road or Freeway.

AND it is hereby agreed and declared that the Authority will at no cost to the Transferor vary or alter the access points defined in this Covenant to such access points as are reasonably required by the Transferor in connection with further development of the Transferor's adjoining land.

Konne

Page 3.

### THE SCHEDULE HERETO

Dominant Tenement (Land Benefited)	Servient Tenement (Land Burdened)
Lots 3, 4, 5, 6 & 7 DP849005 and Lot 20 DP813136	Lot 2 DP849005
Lots 22, 25, 27, 28, 39 and 41 DP849003	Lot 14 DP849003
Lots 21, 29, 30, 33, 34, 37 and 38 DP849003	Lot 13 DP849003

kann

Mar aille

i i

0287184.

10-1280

# REGISTRATION DIRECTION ANNEXURE

Use this side only for First and Second Schedule directions DO NOTUSE BOTH SIDES OF THE FORM.

### FIRST SCHEDULE DIRECTIONS

		I II/O I OO I I DO THE DITTE OF THE O
FOLIO IDENTIFIER	DIRECTION	DETAILS
Vol.8646	PROP	ROADS & TRAFFIC AUTHORITY OF
Fol. 247		NEW SOUTH WALES as to LOTS
		3.4 5 8 9 \$ 10 DP 849005, \$
		Lots' 22 25 27 28 8 46
		DP RUDOOR & THE BROKEN HILL
		PROPRIETARY COMPANY LIMITED
		as to the residue being Lots
		485 DP813136 Lots 188
	-	00 127360 Lots 78 DP 755262
		Lot 2 DP849005 \$ Lot 14 DP849003
		1391 ma 809.4ma & 3035 ma
		GRANTS'
:		

### SECOND SCHEDULE AND OTHER DIRECTIONS

		SEC	DND SCHEDULE	AND OTHER DIRECTIONS
FOLIO IDENTIFIER	DIRECTION	NOIFN TYPE		DETAILS
V.8646F.247		CV.		affecting Lot 2018490054
				Lot 14 DP849003.
V. 8646	ON	AA		Lots 3, 4 & 5 DP 849005
F. 247				& Lots 32 35, 37 & 28
				DP 849003 are required
				for controlled access
-				roads.
				1 1 2 0 010 0005
V.8646	ON	nB		Lots 8, 9 & 10 DP849005
F. 247				are required for road.
				are required tor raw.
V.8646	(NO	27		New Folios have issued
F. 247	0,0			Lots 34589810
				DP 849005 Lots 22
				25 27, 28 & 46 DP 849003 & Vol. 8649
				DP 849003 & Nol. 8649
				Fol 66 for the
				residue.
		<u> </u>		

Reg:R661347 /Doc:DL 0287784 /Rev:20-Oct-1997 /Sts:OK.OK /Prt:29-Jul-2008 07:54 /Pgs:ALL /Seq:7 of 7 Ref:ALSP /Src:M

REGISTRATION DIRECTION ANNEXURE

Use this side only for first and Second Schedule (Breations
DO NOT USE BOTH SIDES OF THE FORM

### FIRST SCHEDULE DIRECTIONS

		DETAILS
FOLIO IDENTIFIER	DIRECTION	DEARG.
et anne manne proprietation par meter er entre 14 d	CONTRACTOR OF	The State of the s
สนา สเสอป	, 1460P	ROADS & TRAFFIC AUTHORITY OF NEW
30		SOUTH WALES as to Lots 21, 24, 26
, , , , , , , , , , , , , , , , , , ,		SOUTH WHILES US TO GOTO OF CALL
		29 30 33 34 37 38 42 43 438
		29 30 33 34 37 38 42 43 & HILL
		CO CO COCO O COUNTED
		PROPRIETARY COMPANY LIMITED
		as to the residue being Lot 13 m
		DP849003.
		1)6,20020.

SECOND SCHEDULE AND OTHER DIRECTIONS

				AND OTHER DIRECTION
FOLIO IDENTIFIER	DIRECTION	NOTFN TYPE	DEALING NUMBER	DETAILS
34731334	ON	CV		affecting Lot 13 DP849003. Lots 21, 24, 26, 29, 30, 33 34, 37 838 DP849003 are required for controlled access roads
36 731324				Lots 31, 24, 26, 29, 30, 33
				34 37 & 38 DP849003
				are required for
				controlled access roods
३७/73/324	100	19B		Lots 42, 43844
301.0.04	0.13			OPBU9003 are required
				Lots 42, 43844  DP849003 are required  For road.
36 131397	02	20		New folios have been
30/10:03				created for Lots 13 21, 24
				১৮ ১৭ ৪০ <u>৪৪, ৪৭, ৪</u> ৪৪,
				Created For Lots 13, 21, 24 26, 29, 30, 33, 34, 37, 38, 42, 43 \$44 DP849003
			NOCT	
	<del></del>			
		-		
	<u></u>	L		

© 8 ₹

3482

Page 1) Vol.

WARNING. THIS DOCUMENT MUST NOT BE REMOVED FROM THE LAND TITLES OFFICE

Crown Grant Vol. 1085 Fol.165

165 Prior Title Vol.12971 Fol.203



13482 <sub>Fol</sub> 189

**EDITION ISSUED** 

1977 11

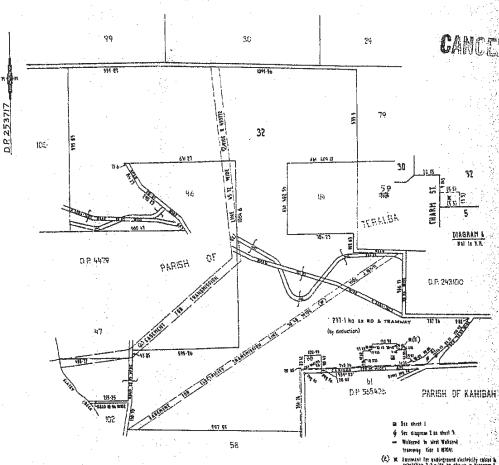
I certify that the person described in the First Schedule is the registered proprietor of the undermentioned estate in the land within described subject nevertheless to such exceptions encumbrances and interests as are shown in the Second Schedule.





### PLAN SHOWING LOCATION OF LAND

LENGTHS ARE IN METRES



#### ESTATE AND LAND REFERRED TO

Estate in Fee Simple in Lot 32 in Deposited Plan 253717 at Edgeworth in the Municipality of Lake Macquarie Parish of Teralba and County of Northumberland. EXCEPTING THEREOUT the roads and tramway shown in the plan hereon and the land below a depth of 15.24 metres from the surface.

#### FIRST SCHEDULE

J. & A. BROWN & ABERMAIN SEAHAM COLLIERIES LIMITED.

- Reservations and conditions, if any, contained in the Grown Grant above referred to.
   J181471 Easement for Transmission Line affecting the part of the land above described designated (F) in plan hereon.
- 3. K453732 Easement for Transmission Line affecting the part of the land above described designated (C) in plan hereon.
- 4. Restrictions as to user created by the registration of Deposited Plan 253717. See 9115882.
  5. Easement for Underground Electricity Cables and Sub-Station affecting the part of the land above described designated (E) in plan hereon created by the registration of Deposited Flan 253717. See Q115882.

PERSONS ARE CAUTIONED AGAINST ALTERING OR ADDING TO THIS CI

Doc: CT 13482-189 Req: B446380

8737178 MF. D でもいろのとしてフ Signature of Registrar General CANCELLATION ENTERED はない DATE NOTE. ENTRIES RULED THROUGH AND AUTHENTICATED BY THE SEAL OF THE REGISTRAR GENERAL ARE CANCELLED NUMBER INSTRUMENT Signeture of Registrar General NATURE 22-3-1978. ENTERED of the Restrictions as to user created by the registration SECOND SCHEDULE (continued) FIRST SCHEDULE (continued) in sec PARTICULARS Registered 25-1-1985 is follo is carealled as to whole/pert upon of D.P. 253717. (See Q115882). computer folios for lots 1,2-3 REGISTERED PROPRIETOR abovementioned plan. 45080L M DATE 0337178 Variation

.loV

681 Joa

787**8**1

(Page 2 of 2 pages)

/Reg: B446392 /Doc: CT 12971-203

/Prt: 21-Jul-2008

NEW BOUTH WALEB

92

(T)

For Crown Grants a.\_ \_\_

Prior Title Vol.12236 Fol.151



JE






12971 Fol.

203

Edition issued 19-1-1976

MINERALS (part)

I certify that the person described in the First Schedule is the registered proprietor of the undermentioned estate in the land within described subject nevertheless to such exceptions encumbrances and interests as are shown in the Second Schedule.



#### ESTATE AND LAND REFERRED TO

Estate in Fee Simple in FIRSTLY the land set out in Part A of the Schedule of Grants hereunder in the Shire of Lake Macquarie Parish of Teralba and County of Northumberland. SECONDLY the minerals in the land set out in Part B hereunder situated as aforesaid. THIRDLY the minerals specified in Section 134 Public Works Act, 1900 in the land set out in Part C hereunder situated as aforesaid. FOURTHLY the minerals specified in Section 141 Public Works Act, 1912 in the land set out in Part D hereunder situated as aforesaid.\* EXCEPTING THEREOUT from the land FIRSTLY above described the roads designated (A), the strip of land formerly road hatched black, the roads designated (B) to such a depth below the surface as to ensure stability of the roadway, the roads designated (C) to a depth of 15.24 metres, below the surface, the road designated (D) to a depth of 30.48 metres below the surface, the land comprised in Deposited Plan 2252, 2253, 3805, 5809, 8910, 230973, 244732, 302716, 315404, 333043, 335187, 367540, 382519, 418656, 418657, 418681, 421411, 450933, 448908, 505610, 925587, 931280, 931912, 934841, 938528, 946749, 961707, 970614, 979867 and 969868 and the minerals reserved by the Crown Grants of Portion 78 and the Grants of 809.4 square metres, 1391 square metres, 5075 square metres, 6779 square metres and the part of 3.556 hectares and from the MINERALS. SECONDLY above described those specified in Section 141, Public Works Act, 1912 as regards Deposited Plan 430933. SECONDLY above described those specified in Section 141, Public Works Act, 1912 as regards Deposited Plan 430933. PART B. Lots 1 to 13 inclusive of Section 1, Lots 1 to 15 inclusive of Section 2, Lots 1 to 29 inclusive of Section 3, Lots 1 to 10 inclusive of Section 4, Lots 1 to 7 inclusive of Section 5, Lots 1 to 22 inclusive and Lots 22 to 48 inclusive of Section 6 and Lots 1 to 10 inclusive of Section 7 in Deposited Plan 3805, Lots 1 to 8 inclusive, Lots 8A, and 9 to 35 inclusive of Section Y and Lots 1 to 10 inclusive of Section Z in Deposited Plan 3809, Lots 1 to 12 inclusive of Section 8, Lots 1 to 12 inclusive of Section 9, Lots 1 to 5 inclusive and Plan 3809, Lots 1 to 12 inclusive of Section 8, Lots 1 to 12 inclusive of Section 9, Lots 1 to 5 inclusive and clots 1 to 17 inclusive and Lots 19 to 22 inclusive and Section 10, Lots 1 to 5 and Lots 7 to 17 inclusive and Lots 19 to 22 inclusive of Section 11 in Deposited Plan 302716, Lot 1 in Deposited Plan 367540, Lot 1 in Deposited Plan 362519, Lot 1 in Deposited Plan 418656, Lot 1 in Deposited Plan 418651, Lot 1 in Deposited Plan 41861, Lot 1 in Deposited Plan 41861, Lot 1 in Deposited Plan 418691, Lot 1 in Deposited Plan 418691, Lot 1 in Deposited Plan 931288, Lot 1 in Deposited Plan 931212, Lot 1 in Deposited Plan 934841, Lot 1 and part Lot 2 in Deposited Plan 946749, Lot 1 in Deposited Plan 961707, Lot 1 in Deposited Plan 970618.

PATC. Lot 1 in Deposited Plan 923587.

PATC. Lot 1 in Deposited Plan 505610 and Lots A to F inclusive in Deposited Plan 938528. \*FIFTHLY the land below a depth of 15.24 metres from the surface of Lot 650 in Deposited Plan 571041.

#### SCHEDULE OF GRANTS

Portion	Grant Re	ference
	Volume	Felio
787	55	136
Pt. 98	909	24
Pt. 99	909	25
46	1085	161
77 -	1085	162
101	1085	165
1391m <sup>2</sup>	31.95	22
Pt. 3.556 ha	3291	127
809.4402	4619	245
6779m <sup>2</sup>	4619	246
3035m2	5282	120

#### FIRST CONEDULE

J. & A. BROWN & ABERMAIN SEAHAM COLLIERIES LIMITED.

#### SECOND SCHEDULE

- 1. Reservations and conditions, if any, contained in the Crown Grants above referred to.
- 2. Easement for Transmission Line created by Transfer No. B827988 affecting the part of the land above described shown in Deposited Plan 191859.
- Easements created by Transfers Nos.F994239, F996968, G73216, G244059, G277132, G397249, G479308, G434573, G620203, G620204, G959846 and G956415 appurtenant to the coal and other minerals and metals in the land above
- Cascribed as more fully set out in the said Transfers.

  Easements and mining rights created by Transfers Nos.Hi35355, Hi40601, H338439, H344685, H431528, H476599, H574711, H668465, H694058, H719618, H967761, J122667 and J20871 appurtenant to the coal and other minerals and metals in the land above described as more fully set out in the said Transfers.

  5. Rights to mine as set out in Transfers Nos. J226445 and K775411.

  6. Right of Way and other rights created by Transfer No. K818912 appurtenant to the coal and other minerals and
- metals under the land above described.
- Right of foot and carriegeway created by Transfer No. H699007 affecting the part of Fortion 98 above described and designated (b) in Deposited Flam 421411.
- 8. Easement for Transmission Line created by Transfer No. J181471 affecting the part of the land above described
- shown as "30.48 wide" in the plan hereon.

  9. Easement for Transmission Line created by Resumption No.K453732 affecting the part of the land above described shown as "45.72 wide" in the plan hereon.

HEREON NOTIFICATION A:NY 80 CERTIFICATE TO THIS ALTERING OR ADDING PERSONS ARE CAUTIONED AGAINST

CHILL TALIBIAN AL THE PRINCIPAL INTERNATIONAL PROPERTY OF THE PR musi pui de nemuten i num ine land iiitlo difide.

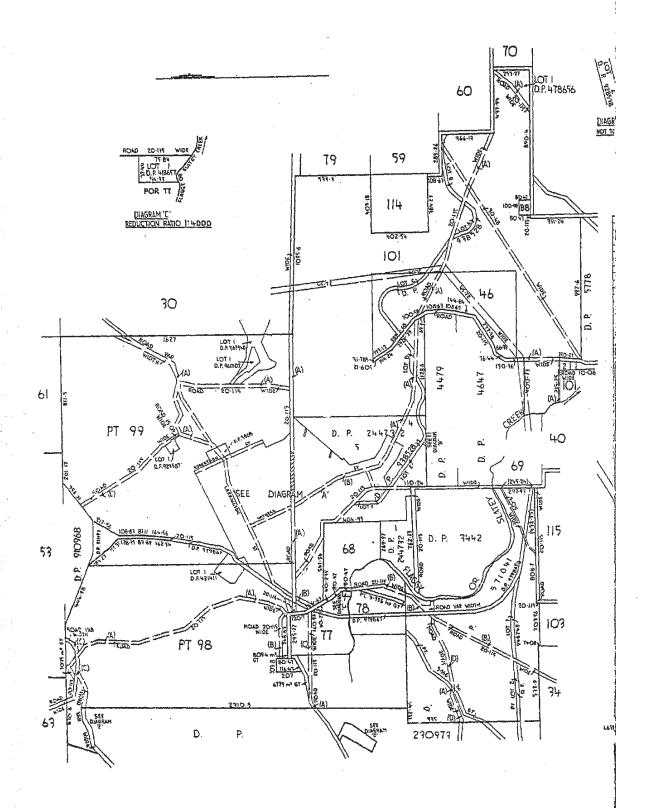
P 378832 003

Reg. Geff. 20 - 9-1976



PLAN SHOWING LC

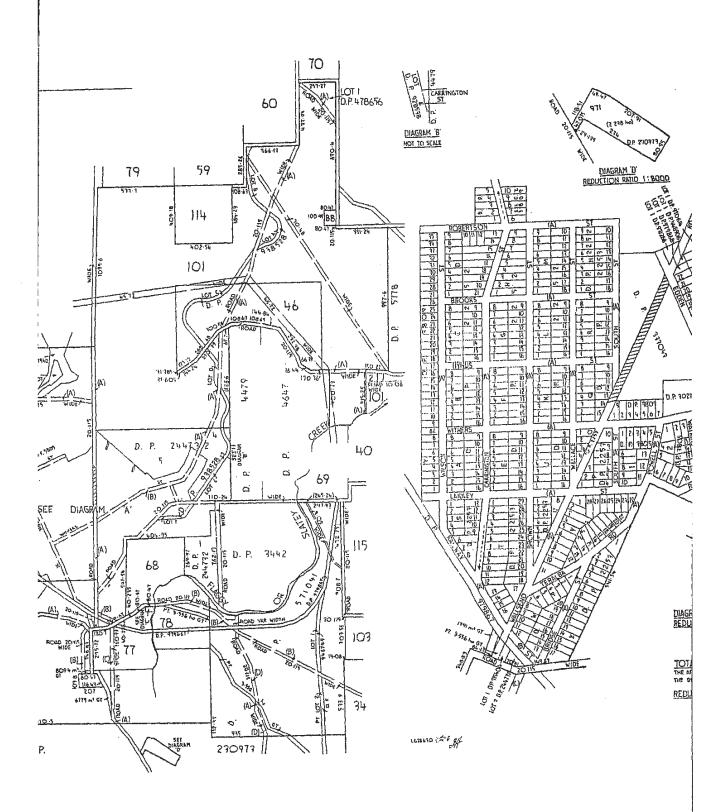
LENGTHS AR





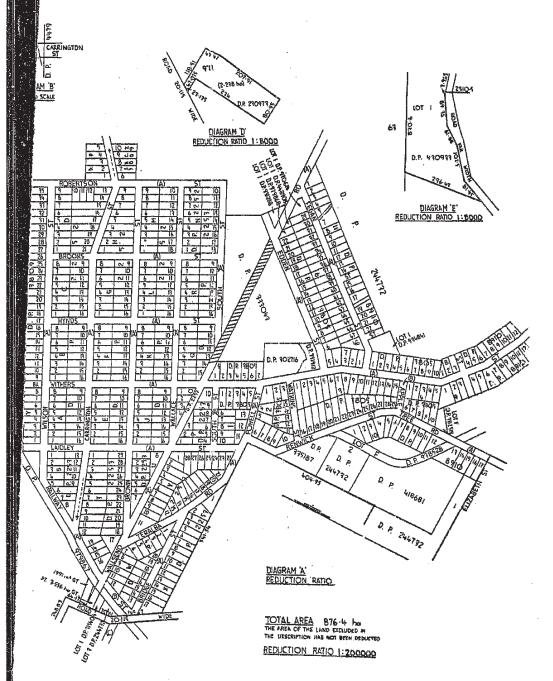
## PLAN SHOWING LOCATION OF LAND

PENCTHS ARE IN METRES



### CATION OF LAND

E IN METRES



100 the off

		FIRST SCHEDULE (continued)					
		REGISTERED PROPRIETOR		MSTRUMENT		1 1 1 1 1 1 1 1 1 1 1 1 1 1 1 1 1 1 1	Signature of 12 19832 PA.
			MAIORE	HUMBER	DAIE		negation Centeron
The dead is reprelled as to	as to	the Whole Ex Road				-	THE COLUMN
		30- i+ (GT)					
Mew Certificates of H	TEN PRI	Mew Cortificates of the neve sauce on the					
for lots in Le position	Z Plan N	for lots in Legosared Plan No. 2521.1 as follows:	NEW CERTIFICATE(S) OF	TITLE ISSUING	्टाव्हर व्या		
1 ot 1 -32 Vol 13	348.7	Fol. 58-189 respectively.	NO DEALING TO BE RE	SUBVEY DRAFTING BRANCH	OUT REFERENCE TO		
Various portions being	ng Rasidu	Narious parties bang Residue of the 12971-203 is now					
	,						
200	0						
					and the state of t		
		SECURD SCHEDULE (confinned)					
NATURE NUMBER	DÄTE	PARTICULARS	ENTERED	Signoture of Registrar General		CANCELLATION	
888 MST Q 115882		Interests created pursuant to Section 88B Conveyancing Act, 1919.					
		by the registration of Deposited Plan 253717	11.5.1977	di-			
		THE INTEREST OF THE COUNCIL OF THE MUNICIPALITY					
		OF LAKE MACAUARIE IN THE NEW ROAD SHOWIN ON					
		D.P. 253717	LL-S-1677	Garage Contraction of the Contra			
		The residue of land in this folio commissee					
	- Landan and American				,		
		REGISTRAR GENERAL	-				

NEW SOUTH WALES

FICATE OF TITLE

PROPERTY ACT, 1900

For Crown Grants see Schedule.

Prior Title Vol.5408 Fol.113



12236 Fol. 151

Edition issued 20-9-1973

MINERALS (PART) L638630

I certify that the person described in the First Schedule is the registered proprietor of the undermentioned estate in the land within described subject nevertheless to such exceptions encumbrances and interests as are shown in the Second Schedule.



ESTATE AND LAND REFERRED TO

Estate in Fee Simple in FIRSTLY the land set out in part A of the Schedule of Grants hereunder in the Shire of Lake Macquarie Parish of Teralba and County of Northumberland. SECONDLY the MINERALS in the land set out in part B hereunder situated as aforesaid. THIRDLY the MINERALS specified in Section 134 Public Works Act 1900 in the land set out in part C hereunder situated as aforesaid. FOURTHLY the MINERALS specified in Section 141 Public Works Act 1912 in the 1438630 pp. land set out in part D hereunder situated as aforesaid. EXCEPTING THEREOUT from the land FIRSTLY above described the roads designated (A), the strip of land formerly road hatched black, the rodds designated (B) to such a depth below the surface as to ensure stability of the roadway, the roads designated (C) to a depth of 15.24 metres below the surface, the road designated (D) to a depth of 30.48 metres below the surface, the land comprised in Deposited 1.5 per Plans 2252, 2253, 3805, 8910, 244732, 302716, 315404, 333043, 335187, 367540, 382519, 418656, 418657, 418681, 421411, 430933, 448908, 505610, 923587, 931288, 931912, 934841, 938528, 946749, 961707, 970614, 979867 and 969868 and the minerals reserved by the Crown Grants of Portion 78 and the Grants of 809.4 square metres, 1391 square metres, 3035 square metres, 6779 square metres and 7.603 hectares, and from the MINERALS SECONDLY above described those specified in Section 141, Public Works Act 1912 as regards Deposited Plan 430933.

#### SCHEDULE OF GRANTS

#### PART A

		PAR	TA		
Number of	Grant Ref.	Number of	Grant Ref.	Number of	Grant Ref.
Portion	Vol. Fol.	Portion	Vol. Fol.	Portion	Vol. Fol.
78	55 136	77	1085 162	7.603 ha.	7 3291 127
Pt.98	909 24	65	1085 163	809.4m2	7 4619 245
Pt.99	909 25	101	1085 165	6779m <sup>2</sup>	4619 246
46	1085 161	1391m <sup>2</sup>	3185 22	3035m <sup>2</sup>	5282 120

PART B Lots 1 to 13 incl. of Sec. 1, Lots 1 to 15 incl. of Sec. 2, Lots 1 to 29 incl. of Sec. Lots 1 to 10 incl. of Sec. 4, Lots 1 to 7 incl. of Sec. 5, Lots 1 to 22 incl. & 29 to 48 incl. of Sec. 6 & 1 to 10 incl. of Sec. 7 in D.P.3805, Lot 1 to 8 incl., 8A, 9 to 35 incl. of Sec. Y & Lots 1 to 10 incl. of Sec. 2 in D.P. 3809, Lots 1 to 12 incl. of Sec. 8, Lots 1 to 12 incl. of Sec. 9, Lots 1 to 5 incl. of Sec. 10, Lots 1 to 5 incl. & 7 to 17 incl. & Lots 19 to 24 incl. of Sec. 9, Lots 1 to 5 incl. or Sec. 10, Lots 1 to 5 incl. a / 10 1/ incl. a Lots 1 to 6 Sec. 11 in D.P. 8910. Lot 971 in D.P. 230973, Lot 1 in D.P. 302716, Lot 1 in D.P. 315404, Lot 1 in D.P. 333043, Lot 1 in D.P. 367540, Lot 1 in D.P. 382519, Lot 1 in D.P. 418656, Lot 1 in D.P. 418657, Lot 1 in D.P. 418681, Lot 1 in D.P. 421411, Lot 1 in D.P. 430933, Lot 1 in D.P. 448908, Feet 1 in D.P. 505610, Lot 1 in D.P. 931288, Lot 1 in D.P. 931912, Lot 1 in D.P. 934841, Lot 1 & Pt. Lot 2 in D.P. 946749, Lot 1 in D.P. 961707, Lot 1 in D.P. 186211 750 970614, Lot 1 in D.P. 979868.

Lot 1 in D.P. 923567. PART Disting Professional Lots A to F incl. D.P. 938528.

FIRST SCHEDULE J. & A. BROWN ABERMAIN SEAHAM COLLIERIES LIMITED.

SECOND SCHEDULE

1. Reservations and conditions, if any, contained in the Crown Grants above referred to.

2. Easement for Transmission Line created by Transfer No. B827988 affecting the part of the land above described shown in Deposited Plan 191859.

above described shown in Deposited Plan 191859.

3. Easements Greated by Transfers Nos. F994239, F996968, G244059, G277182, G397249, G479308, G434573, G620204, G959846 and G956415 appurtenant to the coal and other minerals and metals in the land above described as more fully set out in the said Transfers.

4. Easements and mining rights created by Transfers Nos. H574711, H140601, H476599, H135355, H338439, H437858, H668465, H694058, H967761, J20871, VJ122667, H344685 and H719618 appurtenant to the land above described as more fully set out in the said Transfers.

H338439, H431528, M668465, H694058, H967761, J20871, J122667, H344685 and H719618 appurtenant to the coal and other minerals and metals in the land above described as more fully set out to the said Transfers.

5. Rights to mine as set out in Transfers Nos. J226443 and K775411.

6. Right of Way and other rights created by Transfer No. K818912 appurtenant to the coal and other minerals and metals under the land above described.

7. Right of foot and carriageway created by Transfer No. H699007 affecting the part of Portion 98 above described designated (b) in Deposited Plan 421411.

8. Easement for Transmission Line created by Transfer No. J181471 affecting the part of the land above described shown as "30.48 Wide" in the plan hereon.

9. Easement for Transmission Line created by Resumption No. K453732 affecting the part of the land above described shown as "45.72 Wide" in the plan hereon.

10. Easement for Pipeline created by Transfer No. K851028 affecting the part of the land above described shown as "73.05 Wide" in the plan hereon.

described shown as "3.05 Wide" in the plan hereon.

**B97** 

NOTIFICATION

ANY ő CATE

CERTIF

0

ADDING

80

ALTERING

CAUTIONED

ARE

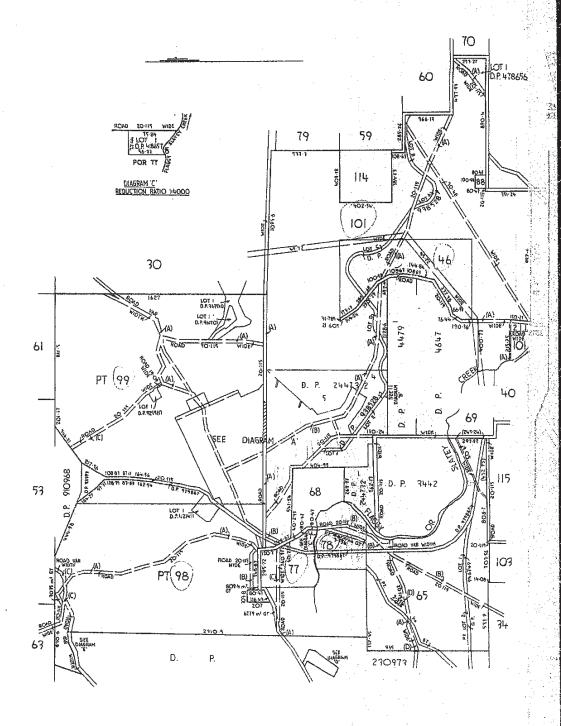
/Req: B446398 /Doc: CT 12236-151 /Prt: 22-Jul-2008

ICATED BY THE SEAL OF THE REGISTRAR GENERAL ARE CANCELLED.



PLAN SHOWE

L

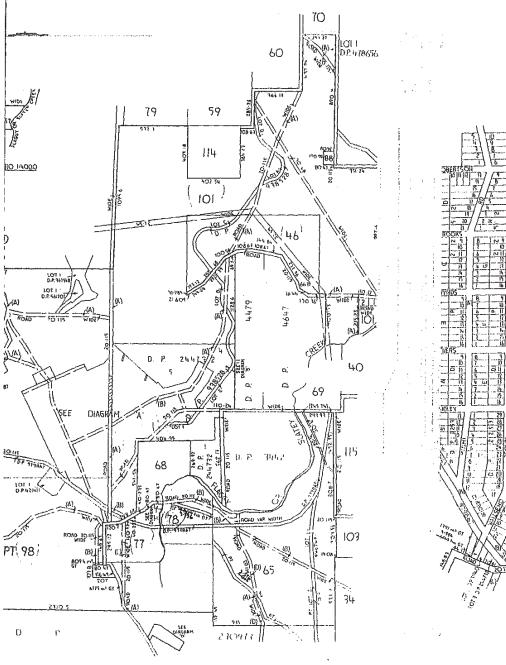


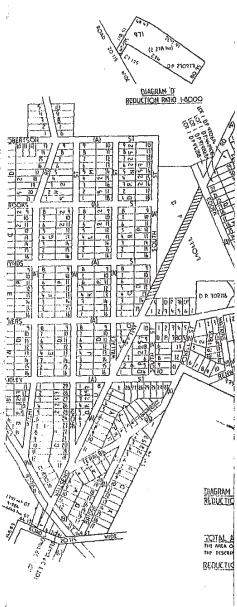


PLAN SHOW!

N OF LAND

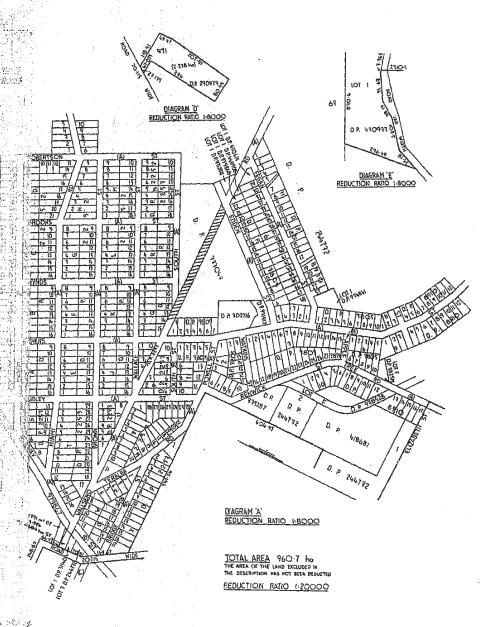
INC RE





A PRON OF LAND

As sectres



L 638630 pps



This deed is canded and New Certificates of For lots in Deposate to the Cortinate of the Cortinates of	This deed is causeshed as to New Certificates of Title have I for lots in Append Plan No-Lots 650, b5.1. Vol. 2715. Fr	This deed is cancelled as to   Park		NATURE	INSTRUMENT E NUMBER	-	CNTERED	Signature of Registrar General	
	Caucelled as to cates of Title have been blan No. 2115.	ve issued on 6 2 1472 Vo. 5 1.1092 Vo. 5 1.1091 Vo. 5 1.1091 Vo. 1510 Vol. 1							
	ates of Trile have been been been been been been been be	10. 5 1.041. as follows:			_			1	110115年
	Special Plan N. 2012.	/e Issued on <u>6 / 1</u> 472 /o <u>5 / 1041</u> as follows: Foll 03,137 respectively					The second control of		一点
	S. C. Vol. 2-71/5	Vo. 5 1.1041 as follows:	in the second se	This dood to marcalina	4	Sec. 1. 3.			L L TO BE
	15.1. Vol. 20.12.	Fol 173, 174 respectively		N. C. Sall	O Called				Control of the contro
	R R R G 1 1 8	The state of the s		VARIOUS	of Tele have	VARIOUS CONTINUE have Issued on 1921	37 61		0128870
	REGIS			u sicifio	THE PERSON NAMED IN				
	R R R G 1 G				40x 12411 10	. 20 S C	.,		
	8.15G19	A CONTRACTOR OF THE PROPERTY O							
		REGISTRAR GRURBAD							-
					1	maryam			
					)	REGISTRAR GENERAL			
			SECOND SCHEDULE (continued)	(par					
NATURE INSTRUMENT	DATE	PAR	PARTICULARS	ENTERED	Signature of Registrar General	-	CANCELLATION		,
	`	it, a parameter and a second							
			Al section						
						1			
					1				
				-					

**NEW SOUTH WALES** 





West.

23 DEC IGAN

I certify that the person named in the First Schedule is the registered proprietor of an estate in fee simple (or such other estate or interest as is set out below) in the land described subject to the recordings appearing in the Second Schedule and to the provisions of the Real Property Act, 1900.



Registrar General



8053

co

Fo

PERSONS ARE CAUTIONED AGAINST ALTERING OR ADDING TO THIS CERTIFICATE OR ANY NOTIFICATION HEREON

First Title:

Vol.55 Fol.136 Vol.909 Fol.25

Val.3291 Vol.5282

Fol.127 Fol.120 Vol.909 Vol.4619 Fol.245

Vol.4619 Fol.246 Vol.1085 Fol.165

Vol.1085 Fol.161 Vol.3185 Fol.122 Vol.1085 Fol.162

Prior Title:

Vol.8649 Fol.66

#### LAND REFERRED TO

FIRSTLY Lots 4 and 5 DP813136, Lots 1 and 2 DP127360, Lot 78 DP755262, Lot 14 DP849003, Lots 1, 2 and 3 DP131988. SECONDLY the minerals in the land set out in Part B hereunder situated as aforesaid. THIRDLY the minerals specified in Section 134 Public Works Act, 1900 in the land set out in Part C hereunder situated as aforesaid. FOURTHLY the minerals specified in Section 141 Public Works Act, 1912 in the land set out in Part D hereunder situated as aforesaid. FIFTHLY the land below a depth of 15.24 metres from the surface of Lot 650 in DP571041 and Lot 980 in DP589701. SIXTHLY the land below a depth of 15.24 metres from the surface of Lots 1 to 32 inclusive in DP253717. Excepting thereout from the land Firstly above described the roads designated (A), the closed road, the roads designated (B) to such a depth below the surface to ensure the stability of the roadway, the roads designated (C) to a depth of 15.24 metres below the surface of the road designated (D) to a depth of 30.48 metres below the surface, the land comprised in Lot 651 in DP571041 and DP2252, 2253, 3805, 3809, 8910, 230973, 244732, 253717, 302716, 315404, 333043, 335187, 367540, 382519, 418656, 418657, 418681, 421411, 430933, 448908, 505610, 589701, 749541, 923587, \$931288, 931912, 934841, 938528, 946749, 961707, 970614, 979867 and 979868 and the minerals reserved by the Crown grants of Portion 78 and the grants of 809.4 square metres, 1391 square metres, 3035 square metres, 6779 square metres and the part of 3.556 hectares and from the Minerals, Secondly above described those minerals specified in Section 141 Public Works Act, 1912 as regards DP430933.

Part B. Lots 1 to 13 inclusive of Section 1, Lots 1 to 15 inclusive of Section 2, Lots 1 to 29 inclusive of Section 3, Lots 1 to 10 inclusive of Section 4, Lots 1 to 7 inclusive of Section 5, Lots 1 to 22 inclusive and Lots 29 to 48 inclusive of Section 6 and Lots 1 to 10 inclusive of Section 7 in DP3805 Lots 1 to 8 inclusive Lots 8A and 9 to 35 inclusive of Section Y and Lots 1 to 10 inclusive of Section Z in DP3809 Lots 1 to 12 inclusive of Section 8, Lots 1 to 12 inclusive of Section 9. Lots 1 to 5 inclusive and Lots 16 to 17 inclusive of Section 10, Lots 1 to 5 inclusive and Lots 7 to 17 inclusive and Lots 19 to 22 inclusive of Section 11 in DP8910 Lots 971 in DP230973, Lot 1 in DP302716, Lot 1 in DP315404, Lot 1 in DP333043, Lot 1 in DP367540, Lot 1 in DP382519, Lot 1 in DP418656, Lot 1 in DP418657, Lot 1 in DP418681, Lot 1 in DP421411, Lot 1 in DP430933, Lot 1 in DP448908, Lot 1 in DP931288, DP931912, Lot 1 in DP934841, Lot 1 and part Lot 2 in DP946749, Lot 1 in DP961707, Lot 1 in DP970614 and Lot 1 in DP979868

PART C. Lot 1 in DP923587, PART D. Lot 1 in DP505610 and Lots A to Finclusive in DP938528 in the Shire of Lake Macquarie Parish of Teralba County of Northumberland

FIRST SCHEDULE

4MexiceD 5-11-1998\_002504

THE BROKEN HILL PROPRIETARY COMPANY LIMITED

GENERAL REGISTRAR ENTRIES RULED THROUGH AND AUTHENTICATED BY THE SEAL OF THE

	8C53	8
VOI		Fol

### FIRST SCHEDULE (continued)

#### REGISTERED PROPRIETOR

Registrar General

DPISE 1000408 Registered 22.4.1999
This folio is cancelled as to whether upon creation of computer folios for lots 104,105 & 107 abovementioned plan.

PART BENUT LOT 14 DP849003



The residue of land in this folio semprises is comprised in worlden VOL 8655 FOL

#### SECOND SCHEDULE (continued)

#### PARTICULARS

Registrar General

CANCELLATION

- 1. Reservations and conditions in the Crown Grant.
- 2. B827988 Easement for transmission line affecting the part of the land above described designated (S) in DP813136
- F994239, F996968, G73216, G244059, G277182, G397249, G479308, G434573, and other minerals in the land above described
- H135355, H140601, H338439, H344685, H431528, H476599, H574711, H668465, H694058, H719618, H967761, J122667 and J20871 Easements and mining rights appurtenant to the coal and other minerals and metals in the land above descrived
- 5. H699007 Right of foot and carriageway affecting the part of portion 98 above described designated (U) in DP813136
- J226443 and K775411 Right to mine
  - 7. K453732 Easement for transmission line affecting part of the land above described shown so burdened in DP849003
- 8. K453732 Easement O268489 Request Easement now vested in Shortland Electricity
- 9. K818912 Right of way and other rights appurtenant to the coal and other minerals and metals under the above described
- 10. R21198 Easment for watermain (limited in depth) affecting the part of the land above described designated (T) in DP813136
- 11. W866179 Easement for pipeline affecting the part of the land above described designated (R) in DP813136
- 112. Y7598 Covenant
- 13. Y559045, Y559046, Y559047, Y559047, Y559049, Y559050, Y559051 & Y559050, Y559050, Y559051 & Y559050, Y559050, Y559051 & Y559050, Y
- 14. Y988127 Easement for electrical transmission line and access 15 wide affecting part of the land above described designated (Q) in DP813136
  15. I480128 Covenant affecting Lot 5 in DP813136
- 46. O287784 Covenant affecting Lot 14 in DP849003
- 17. 0965872 Request Proposed Acquisition Pursuant to Sec. 11 Land Acquisition (Just Terms Compensation) Act, 1991 being easement to drain water 12 wide and variable shown in DP265143. Registered 12-3-1996.

5093983 28-7-1998 5168394/5/6/7/8

NOTATIONS AND UNREGISTERED DEALINGS

# CERTIFICATE OF TITLE

REAL PROPERTY ACT, 1900



Registrar General-

NEW SOUTH WALES

I certify that the person named in the First Schedule is the registered proprietor of an estate in fee simple (or such other estate or interest as is set out below) in the land described subject to the recordings appearing in the Second Schedule

EDITION ISSUED 14 SEP 1995

8649 Fol. 66

(Page 1) Vol

PERSONS ARE CAUTIONED AGAINST ALTERING OR ADDING TO THIS CERTIFICATE OR ANY NOTIFICATION HEREON

First Title: Vol.55 Fol.136, Vol.3291 Fol.127, Vol909 Fol.24 & 25, Vol.5282 Fol.120 Vol.4619 Fol.245 & 246, Vol.1085 Fol.161, 162 & 165, Vol.3185 Fol.22

and to the provisions of the Real Property Act, 1900.

**Prior Title** Vol.8646 Fol.247

#### LAND REFERRED TO

Firstly Lots 4 & 5 DP813136, Lot2 DP849005, Lots 1 & 2 DP127360, Lot 78 DP755262, Lot 14 DP849003, 1391m2, 809.4m2 &3035m2. Grants in the Shire of Lake Macquarie Parish of Teralba County of Northumberland SECONDLY the minerals in the land set out in Part B hereunder situated as aforesaid. THIRDLY the minerals specified in Section 134 Public Works Act, 1900 in the land set out in Part C hereunder situated as aforesaid. FOURTHLY the minerals specified in Section 141 Public Works Act, 1912 in the land set out in Part D hereunder situated as aforesaid. FIFTHLY the land below a depth of 15.24 metres from the surface of Lot 650 in DP571041 & Lot 980 in DP589701. SIXTHLY the land below a depth of 15.24 metres from the surface of Lots 1 to 32 inclusive in DP253717. EXCEPTING THEREOUT from the land FIRSTLY above described the roads designated (A), the closed road, the roads designated (B) to such a depth below the surface to ensure the stability of the roadway, the roads designated (C) to a depth of 15.24 metres below the surface of the road designated (D) to a depth of 30.48 metres below the surface, the land comprised in Lot 651 in DP571041 & DP2252, 2253, 3805, 3809, 8910, 230973, 244732, 253717, 302716, 315404, 333043, 335187, 367540, 382519, 418656, 418657, 418681, 421211, 430933, 448908, 505610, 589701, 749541, 923587, 931228,931912, 934841, 938528, 946749, 961707, 970614, 979867 & 979868 & the minerals reserved by the Crown grants of Portion 78 & the grants of 809.4 square metres, 1391 square metres, 3035 square metres, 6779 square metres & the part of 3.556 hectares & from the MINERALS, SECONDLY above described those minerals specified in Section 141 Public Works Act, 1912 as regards DP430933

PART B. Lots 1 to 13 inclusive of Section 1,Lots 1 to 15 inclusive of Section 2, Lots 1 to 29 inclusive of of Section 3, Lots 1 to 10 inclusive of Section 4, Lots 1 to 7 inclusive of Section 5, Lots 1 to 22 inclusive & Lots 29 to 48 inclusive of Section 6 & Lots 1 to 10 inclusive of Section 7 in DP3805 Lots 1 to 8 inclusive Lots 8A & 9 to 35 inclusive of Section Y & Lots 1 to 10 inclusive of Section Z in DP3809 Lots 1 to 12 inclusive of Section 8, Lots 1 to 12 inclusive of Section 9, Lots 1 to 5 inclusive & Lots 16 & 17 of Section 10, Lots 1 to 5 inclusive & Lots 7 to 17 inclusive & Lots 19 to 22 inclusive of Section 11 in DP8910 Lot 971 in DP230973, Lot 1 in DP302716 Lot 1 in DP 315404 Lot 1 DP333043 Lot 1 367540 Lot 1 in DP382519 Lot 1 DP418656 Lot 1 in DP418657 Lot 1 in DP418681 Lot 1 in DP421411 Lot 1 in DP430933 Lot 1 in DP448908 Lot 1 in DP931288 DP931912 Lot 1 in DP934841 Lot 1 & part Lot 2 in DP946749 Lot 1 in DP961707 Lot-1 in DP970614 Lot 1 in DP979868

PART C. Lot 1 in DP923587

PART D. Lot 1 in DP505610 & Lots A to F inclusive in DP938528 FIRST SCHEDULE

THE BROKEN HILL PROPRIETARY COMPANY LIMITED

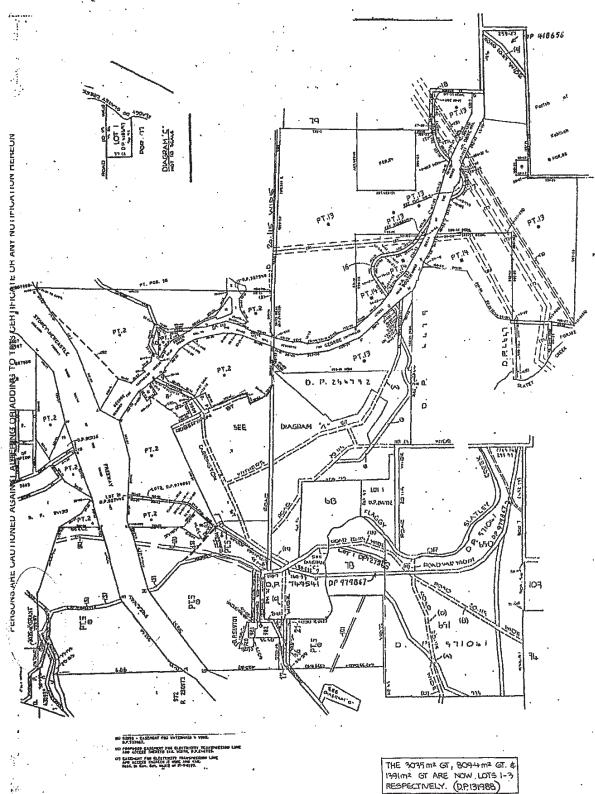
### SECOND SCHEDULE

1. Reservations and conditions in the Crown Grant.

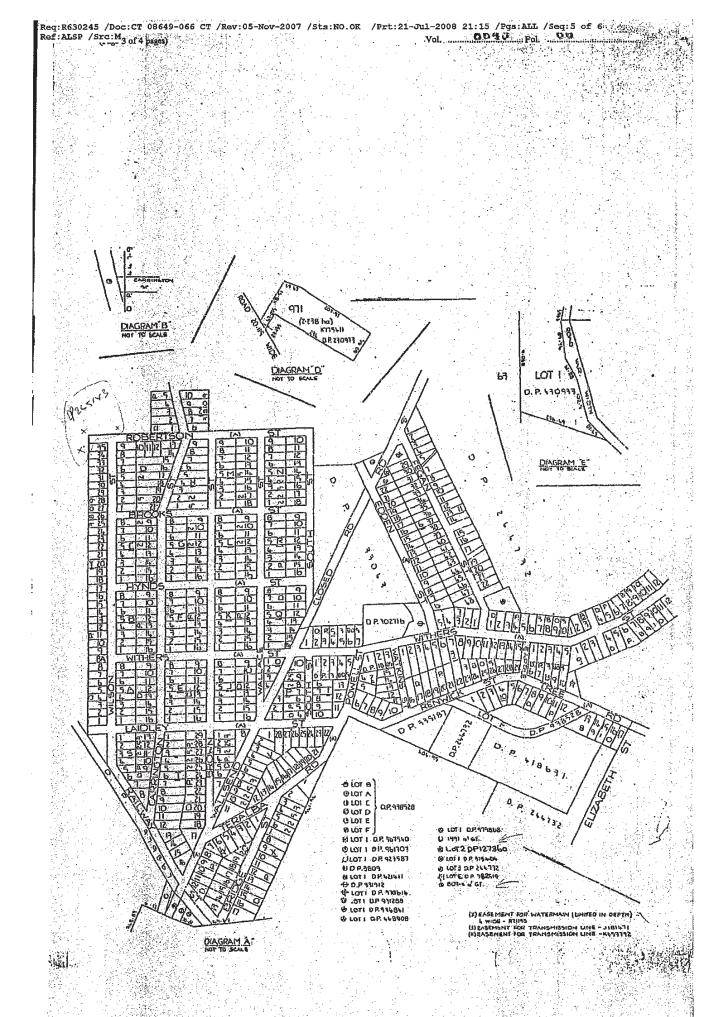
	SP /Src:M (Page 2 of 2 pages) Vol	/Seq:2 of 6	
	STRIASA STRICTURE LC . 55		-
	FIRST SCHEDULE (continued)		
-	REGISTERED PROPRIETOR		Registrar General
	+		
	SECOND SCHEDULE (continued)		
	PARTICULARS	Registrar General	CANCELLATION
	<ol> <li>B827988 Easement for transmission line affecting the part of the land above described designated (S) in DP813136</li> <li>F994239, F996968, G73216, G244059, G277182, G397249, G479308, G434573, G620203 G620204, G959846 &amp; G956415 Easements appurtenant to the coal &amp; other minerals in the land above described</li> <li>H135355, H140601, H338439, H344685, H431528, H476599, H574711, H668465, H694058 H719618, H967761, J122667 &amp; J20871 Easements &amp; mining rights appurtenant to the coal &amp; other minerals &amp; metals in the land above described</li> <li>H699007 Right of foot &amp; carriageway affecting the part of portion 98 above described designated (U) in DP813136</li> <li>J226443 &amp; K775411 Right to mine</li> <li>K453732 Easement for transmission line affecting part of the land above described shown so burdened in DP849003</li> <li>K453732 Easement O268489 Request Easement now vested in Shortland Electricity</li> <li>K818912 Right of way &amp; other rights appurtenant to the coal &amp; other minerals &amp; metals under the above described</li> <li>R21198 Easement for watermain (limited in depth) affecting the part of the land above described designated (T) in DP813136</li> <li>Y7598 Covenant</li> <li>Y559045, Y559046, Y559047, Y559048, Y559049, Y559050, Y559051 &amp; Y559052 Easement to mine coal within the land above described. Registered 27.2.1990</li> <li>Y988127 Easement for electricial transmission line &amp; access 15 wide affecting part of the land above described designated (Q) in DP813136</li> <li>Govenant affecting Lots 5 in DP813136 &amp; Lot 2 DP849005.</li> <li>O287784 Covenant affecting Lot 2 in DP849005 &amp; Lot 14 in DP849003</li> </ol>		
1. C.D (C)	O965872 Request Proposed Acquisition Pursuant to Sec II Land Acquisition C Just Terms Compensation) Act, Land Acquisition C Just Terms Compensation) Act, I and Acquisition C Just Terms Compensation) Act, I and Acquisition C Just Terms Compensation) Act, I and Acquisition C Just Terms Competer to Just Acquisition of Computer follows for Lots 1000-1001 DP B70054  Registered 9-12-1007ATIONS AND UNREGISTERED DEALINGS  The Acquisition C Just Terms Competer follows for Lots 1000-1001 DP B70054  Registered 9-12-1007ATIONS AND UNREGISTERED DEALINGS		

#### PLAN SHOWING LOCATION OF LAND

LENGTHS ARE IN METRES



		FIRST SCHEDU	E (continued)		
-		REGISTERED PROPRIE			Registrar Genera
			***************************************		
					1
				•	
					ĺ
					į.
	-				
	•				]
		SECOND SCHEDU	JLE (continued)		
· · · · · · · · · · · · · · · · · · ·		PARTICULARS		Registrar General	CANCELLATIO
	•				
•					
			•		-
					<u> </u>
					]
					[
				Į.	
<u> </u>		MODELETON	OVOTEBED WILLIAM		
		NOTATIONS AND UNRE	GISTERED DEALINGS	<del> </del>	
			{		



SECOND SCHEDULE (continued)  PARTICULARS  Displac Good CAMSELATION  CERTIFICATE OF TITLE CANCELLED WHOLE, NEW TITLE TO ISSUE BEING NOL. 86-53 FOL. 9  NOTATIONS AND UNREGISTERED DEALINGS		FIRST SCHEDULE (continued)		0,1
PARTICULARS Registra General CANCELLATION  CERTIFICATE OF TITLE CANCELLED WHOLE. NEW TITLE TO ISSUE BEING VOL. 86573 FOL. 8		REGISTERED PROPRIETOR		Registrar General
PARTICULARS Registra General CANCELLATION  CERTIFICATE OF TITLE CANCELLED WHOLE. NEW TITLE TO ISSUE BEING VOL. 86573 FOL. 8				
PARTICULARS Registra General CANCELLATION  CERTIFICATE OF TITLE CANCELLED WHOLE. NEW TITLE TO ISSUE BEING VOL. 86573 FOL. 8				
PARTICULARS Registra General CANCELLATION  CERTIFICATE OF TITLE CANCELLED WHOLE. NEW TITLE TO ISSUE BEING VOL. 86573 FOL. 8				
PARTICULARS Registra General CANCELLATION  CERTIFICATE OF TITLE CANCELLED WHOLE. NEW TITLE TO ISSUE BEING VOL. 86573 FOL. 8				
PARTICULARS Registra General CANCELLATION  CERTIFICATE OF TITLE CANCELLED WHOLE. NEW TITLE TO ISSUE BEING VOL. 86573 FOL. 8				1
PARTICULARS Registra General CANCELLATION  CERTIFICATE OF TITLE CANCELLED WHOLE. NEW TITLE TO ISSUE BEING VOL. 86573 FOL. 8	A			
PARTICULARS Registra General CANCELLATION  CERTIFICATE OF TITLE CANCELLED WHOLE. NEW TITLE TO ISSUE BEING VOL. 86573 FOL. 8				
PARTICULARS Registra General CANCELLATION  CERTIFICATE OF TITLE CANCELLED WHOLE. NEW TITLE TO ISSUE BEING VOL. 86573 FOL. 8				
PARTICULARS Registra General CANCELLATION  CERTIFICATE OF TITLE CANCELLED WHOLE. NEW TITLE TO ISSUE BEING VOL. 86573 FOL. 8				
PARTICULARS Registra General CANCELLATION  CERTIFICATE OF TITLE CANCELLED WHOLE. NEW TITLE TO ISSUE BEING VOL. 86573 FOL. 8				100
PARTICULARS Registra General CANCELLATION  CERTIFICATE OF TITLE CANCELLED WHOLE. NEW TITLE TO ISSUE BEING VOL. 86573 FOL. 8				
PARTICULARS Registra General CANCELLATION  CERTIFICATE OF TITLE CANCELLED WHOLE. NEW TITLE TO ISSUE BEING VOL. 86573 FOL. 8		그는 얼마를 하고 있는 것이 되었다. 그 얼마 없는 그 것이		
PARTICULARS Registra General CANCELLATION  CERTIFICATE OF TITLE CANCELLED WHOLE. NEW TITLE TO ISSUE BEING VOL. 86573 FOL. 8				
PARTICULARS Registra General CANCELLATION  CERTIFICATE OF TITLE CANCELLED WHOLE. NEW TITLE TO ISSUE BEING VOL. 86573 FOL. 8				
PARTICULARS Registra General CANCELLATION  CERTIFICATE OF TITLE CANCELLED WHOLE. NEW TITLE TO ISSUE BEING VOL. 86573 FOL. 8		그는 생활활활화 하는 그래요.		
PARTICULARS Registra General CANCELLATION  CERTIFICATE OF TITLE CANCELLED WHOLE. NEW TITLE TO ISSUE BEING VOL. 86573 FOL. 8				1
CERTIFICATE OF TITLE CANCELLED WHOLE, NEW TITLE TO ISSUE BEING VOL. 8653 FOL. 8		SECOND SCHEDULE (continued)		
WHOLE, NEW TITLE TO ISSUE BEING VOL. 8653 FOL. 8		PARTICULARS	Registrar General	CANCELLATION
WHOLE, NEW TITLE TO ISSUE BEING VOL. 8653 FOL. 8				
WHOLE, NEW TITLE TO ISSUE BEING VOL. 8653 FOL. 8				
WHOLE, NEW TITLE TO ISSUE BEING VOL. 8653 FOL. 8				
WHOLE, NEW TITLE TO ISSUE BEING VOL. 8653 FOL. 8				
BEING VOL. 8653 FOL. 8				
NOTATIONS AND UNREGISTERED DEALINGS		BEING VOL. 8653 FOL. 8		
NOTATIONS AND UNREGISTERED DEALINGS				
NOTATIONS AND UNREGISTERED DEALINGS				
NOTATIONS AND UNREGISTERED DEALINGS				
NOTATIONS AND UNREGISTERED DEALINGS	Q.			
NOTATIONS AND UNREGISTERED DEALINGS				
NOTATIONS AND UNREGISTERED DEALINGS				
NOTATIONS AND UNREGISTERED DEALINGS				
NOTATIONS AND UNREGISTERED DEALINGS				
NOTATIONS AND UNREGISTERED DEALINGS				
NOTATIONS AND UNREGISTERED DEALINGS				
NOTATIONS AND UNREGISTERED DEALINGS				
NOTATIONS AND UNREGISTERED DEALINGS				
NOTATIONS AND UNREGISTERED DEALINGS				
NOTATIONS AND UNREGISTERED DEALINGS				
NOTATIONS AND UNREGISTERED DEALINGS				
NOTATIONS AND UNREGISTERED DEALINGS				
NOTATIONS AND UNREGISTERED DEALINGS				
NOTATIONS AND UNREGISTERED DEALINGS				
NOTATIONS AND UNREGISTERED DEALINGS				
NOTATIONS AND UNKEGISTERED DEALINGS		NAME OF THE OWNER		
		NOTATIONS AND UNREGISTERED DEALING	is	
			Investigation of	
	4.4 (4.5)			

ERTY ACT, 1900

8646

247

**EDITION ISSUED** 

30 MAR 1994

I certify that the person named in the First Schedule is the registered proprietor of an estate in fee simple (or such other estate or interest as is set out below) in the land described subject to the recordings appearing in the Second Schedule

and to the provisions of the Real Property Act, 1900.

Registrar General-

12971-203 12360 -18

First Title Vol.55 Fol.136

Vol.3291 Fol.127

Vol.909 Fols,24 & 25 Vol.1085 Fels.101,162 & 165

Vol.4619 Fois, 245 & 246 Vol.5282 Fol.120

Vol.3185 Fol.22

Prior Title Vol.15523 Fol.33

#### LAND REFERRED TO

Estate in Fee Simple FIRSTLY Lots 5 & 6 DP813136, Lots 1 & 2 DP127360 Lots 78, 46, 17 & 120 DP755262 & 1391m2, 809.4m2, 200.4m2, 200.5m2 Grants in the Shire of Lake Macquarie Parish Teraliba County of Northumberland, SECONDLY the minerals in the land set out in Part B hereunder situated as aforesaid. THIRDLY the minerals specified in Section 134 Public Works Act, 1900 in the land set out in Part C hereunder situated as aforesaid. FOURTHLY the minerals specified in Section 141 Public Works Act, 1912 in the land set out in Part D hereunder situated as aforesaid. FIFTHLY the land below a depth of 15.24 metres from the surface of Lot 650 in DP571041 & Lot 980 in DP589701. SIXTHLY the land below a depth of 15.24 metres from the surface of Lots 1 to 32 inclusive in DP253717. EXCEPTING THEREOUT from the land FIRSTLY above described the roads designated (A) the closed road the roads designated (E) to such a depth below the surface as to ensure stability of the roadway the roads designated (C) to a depth of 15.24 metres below the surface of the road designated (D) to a depth of 30.48 metres helow the surface the land comprised in Lot 651 in DP571041 & DP2252, 2253, 3805, 3809, 8910, 230973, 244732, 253717, 302716, 315404, 333043, 335187, 367540, 382519, 418656, 416657, 418681, 421211, 430933, 448908, 505610, 589701, 749541, 923687, 931228, 931912, 934841, 938528, 946749, 961707, 970614, 979867 & 979868 & the minorals reserved by the Grown grants of Portion 78 & the grants of 309.4 square metres, 1391 square metres, 3035 square metres, 6779 square metres and the part of 3.556 hectares and from the MINERALS, SECONDLY above described those minerals specified in Section 141 Public Works Act, 1912 as regards DP430933.

PART B. Lots 1 to 13 inclusive of Section 1 to 15 inclusive of Section 2, Lots 1 to 29 inclusive of Section 3, Lots 1 to 10 inclusive of Section 4, Lots 1 to 7 inclusive of Section 5, Lots 1 to 22 inclusive & Lots 29 to 48 inclusive of Section 6 & Lots 1 to 10 inclusive of Section 7 in DP3805, Lots 1 to 8 inclusive Lots 8A & 9 to 35 inclusive of Section Y & Lots 1 to 10 inclusive of Section Z in DP3809 Lots 1 to 12 inclusive of Section 8 Lots 1 to 12 inclusive of Section 9 Lots 1 to 5 inclusive & Lots 16 & 17 of Section 10 Lots 1 to 5 inclusive & Lots 7 to 17 inclusive & Lots 19 to 22 inclusive of Section 11 in DP8910 Lat 971 in DP230973 Lat 1 in DP302716 Lat 1 in DP315404 Lot 1 in DP333043 Lot 1 in DP367540 Lot 1 in DP382519 Lot 1 in DP418656 Lot 1 in DP418657 Lot 1 in DP418681 Lot 1 in DP421411 Lot 1 in DP430933 Lot 1 in DP448908 Lot 1 in DP931288 DP931912 Lot 1 in DF924841 Lot 1 & part Lot 2 in DP946749 Lot 1 in DP961707 Lot 1 in DF970614 Lot 1 in DP979808.

PART C. Lot 1 in DF923587.

PART D. Lot 1 in DP505610 & Lots A to F inclusive in DP938528.

FIRST SCHEDULE

THE BROKEN HILL PROPRIETARY COMPANY LIMITED

SECOND SCHEDULE

Reservations and conditions in the Crown Grant.

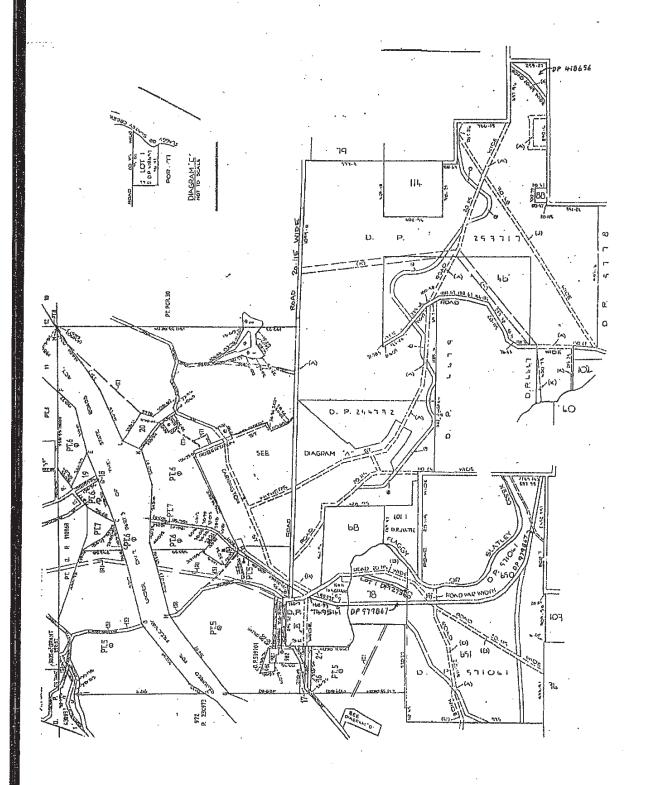
Page I) Vol

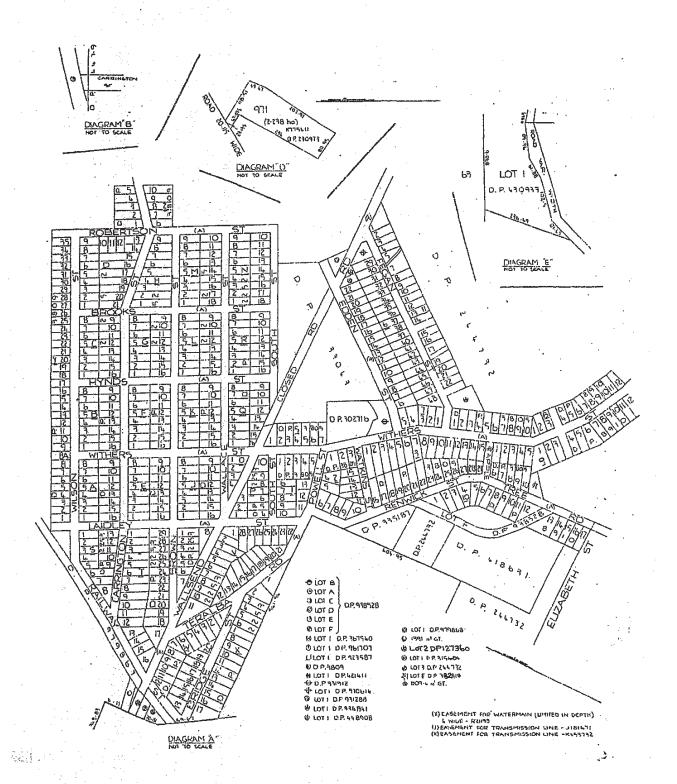
NOTE: ENTRIES RULED THROUGH AND AUTHENTICATED BY THE SEAL OF THE REGISTRAR GENERAL



### PLAN SHOWING LOCATION OF LAND

LENGTHS ARE IN METRES





FIRST SCHEDULE (continued)			
	FIRST	SCHEDIILE.	(continued)

### REGISTERED PROPRIETOR

Registrar General

Roads & Traffic Authority of New South Wides as to Lots 34,5,8,9 \$ 10 in DP 849005 & Lots 22, 25,27, 28 \$ 46 in DP849003 and The Broken Hill Proprietory Company Limited as to the residue being lds 4 \$ 5 in DP813136, Late 1 & 2 in DP12736, Lot 78 in DP755262 Lot 2 is DP 849 005 Lot 14 is D849003, 1391 m2, 809.4 m2 ! and 3035 m2 Crants by Transfer 000 7784 Pagistered ad. 8 1995

THE PROPERTY OF THE STREET OF THE MENT LOTTO IS

#### SECOND SCHEDULE (continued)

PARTICULARS

Registrar General CANCELLATION

B827988 Easement for transmission line affecting the part of the land above described

designated (S) in DP813136. F994239, F996968, G73216, G244059, G277182, G397249, G479308, G434573, G620203,

G620204, G959846 & G956415 Easements appurtenant to the coal & other minerals in the land above described.

H135355, H140601, H338439, H344685, H431528, H476599, H574711, H668465, H694058, H719618, H967761, J122667, & J20871 Easements & mining rights appurtenant to the coal & other minerals & metals in the land above described.

H699007 Right of foot & carriageway affecting the part of Portion 98 above described designated (U) in DP813136.

4181471 Ecsement for transmission line alleeting the part of the land above described shown in plan with J181471. J226443 & K775411 Right to mine.

K453732 Easement for transmission line affecting part of the land above described shown in plan with K453732.

K818912 Right of way & other rights appurtenant to the coal & other minerals & metals under the land above described.

R21198 Easement for watermain (limited in depth) affecting the part of the land above described designated (T) in DP813136.

W866179 Easement for pipeline affecting the part of the land above described designated (R) in DP813136.

Y7598 Covenant.

Y559045, Y559046, Y559047, Y559048, Y559049, Y559050, Y559051, & Y559052 Transfers. Easement to mine coal within the land above described, Registered 27.2.1990. Y988127 Transfer. Easement for electricity transmission line % access 15 wide affecting part of the land above described designated (H),(L),(M),(N),(O),(P),(Q),(R),(S) & (T) in In DP640499,

1480128 Covenant affecting Lots 5 & 6 in DP813136.

Easement for transmission line & access affecting the part of Lot 6 designated (B) in

DP846525, Gaz. 17.0,1003 Fcl. 6893, Acquired for Shortland Electricity.

K 453732 Eaglment 0.268 489 Request Eacherent now rested in Shortland Electricity. Registered 1.6.1995

DP849005 and Lot 14 in DP849003 2977. affecting Lat 2 in DP849005 and Lat 14 in DP849003 Registered 228 95 DOSTIBLE APPLICATION. Lots 3/4/5 in DP849005 & Lots 27,05,07 & 38 in DP849005 are required for controlled access road, Registered 20087184 Reprinted Lots 8,9 & 10 in DP849005 & Lot 46 in DP849003.

OD87184 Reprinted for road, Registered 20.8, 19918.

00 87784. Application New Folios have issued Lots 3, 4,5, 8,9,4 10 in DP 849000, Lots 32, 25, 27, 28 2 46 12 00849003 2 VAI. 8649



NOTATIONS AND UNREGISTERED DEALINGS

DP 265143 (EACH-1200ACED)-R

NOTE: ENTRIES RULED THROUGH AND AUTHENTICATED BY THE SEAL OF THE REGISTRAR GENERAL ARE CANCELLED

NEW SOUTH WALES

For Crown Grants see Schedule Prior Title Vol.12971 Fol.203

/Req: B446329 /Doc: CT 13482-190

/Prt: 28-Jul-2008

\*

13482

190

**EDITION ISSUED** 

30 1977

I certify that the person described in the First Sche sale is the registered proprietor of the undermentioned estate in the land within described subject nevertheless to such exceptions encumbrances and interests as are shown in the Second Schedule.



Registrar General.

CANCELLE

#### ESTATE AND LAND REFERRED TO

Estate in Fee Simple in FINSTIX the land set out in Fart A of the Schedule of Grants hereunder in the Shire of Lake Macquarie 1976M7.

Parish of Tevalba and County of Morthmaberland. SECOMDIX the minerals in the land set out in Fart B hereunder situated as a foresaid. THIRDIX the inserals specified in Section 134 Public Morks act, 1901 in the land set out in Fart d, Dreumanner situated as a foresaid. FOURTEX the minerals specified in Section 134 Public Morks act, 1901 in the land set out in Fart d, Dreumanner situated as a foresaid. FOURTEX the minerals specified in Section 134 Public Morks act, 1901 in the land set out in Fart d, Dreumanner situated as a foresaid. FOURTEX the minerals specified in Section 134 Public Morks act, 1901 in the land set out in Fart d, Dreumanner and Section 134 Public Morks act, 1901 in the land set out in Fart d, Dreumanner and Section 134 Public Morks act, 1901 in the land set out in Fart d, Dreumanner and Section 134 Public Morks act, 1901 in Section 134 Public Morks and Section 134 P

1).Vol.

PORTION	GRANT REFERENCE VOLUME FOLIO
78 Pt 99 Pt 99 46 77 101 1391 m <sup>2</sup> Pt 3.556 ha 809.4 m <sup>2</sup> 6779 m <sup>2</sup> 3035 m <sup>2</sup>	55 136 909 24 909 25 1085 161 1085 165 3185 22 3291 127 4619 245 4619 246

FIRST SCHEDULE

1976M7

Reg. Gen.

SECOND SCHEDNIE

Reservations and conditions, if any, contained in the Crown Grant above referred to.

B827988 Easement for Transmission Line affecting the part of the land above described shown in Deposited Plan 191859.

F994259,F996966,G73216,G244059,G277182;G397249,G479308,G434573,G620203,G620204,G959846, and G956415. Easements appurtement to the coal and other minerals and metals in the land above described.

H135355,H140601,H338439,H344685,H475599,H574711,H668465,H694059,H79618,H97772;J122667 and J20871. Easements and mining rights appurtement to the coal and other minerals and metals in the land above described.

H699007 Hight of Poot and Carriageway affecting the part of Portion 98 above described designated (b) in Deposited Plan 42:

J181471 Easement for Transmission Line affecting the part of the land above described designated (J) in plan hereon.

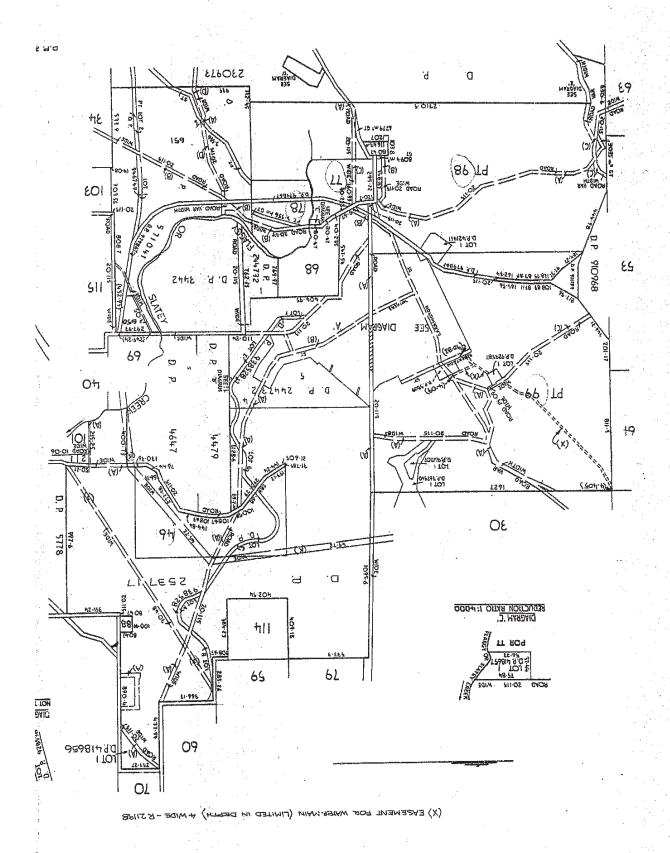
J226443 and K775411. Rights to mine.

8. K453732 Resement for Transmission Line affecting the part of the land above described designated (K) in plan hereon.

9. K818912 Right of Way and other rights appurtenant to the coal and other minerals and metals under the land above described.

RULED THROUGH AND AUTHENTICATED BY THE SEAL OF THE REGISTRAR GENERAL ARE CANCELLED.

ANY NOTIFICATION HEREON PERSONS ARE CAUTIONED AGAINST ALTERING OR ADDING TO THIS CERTIFICATE OR



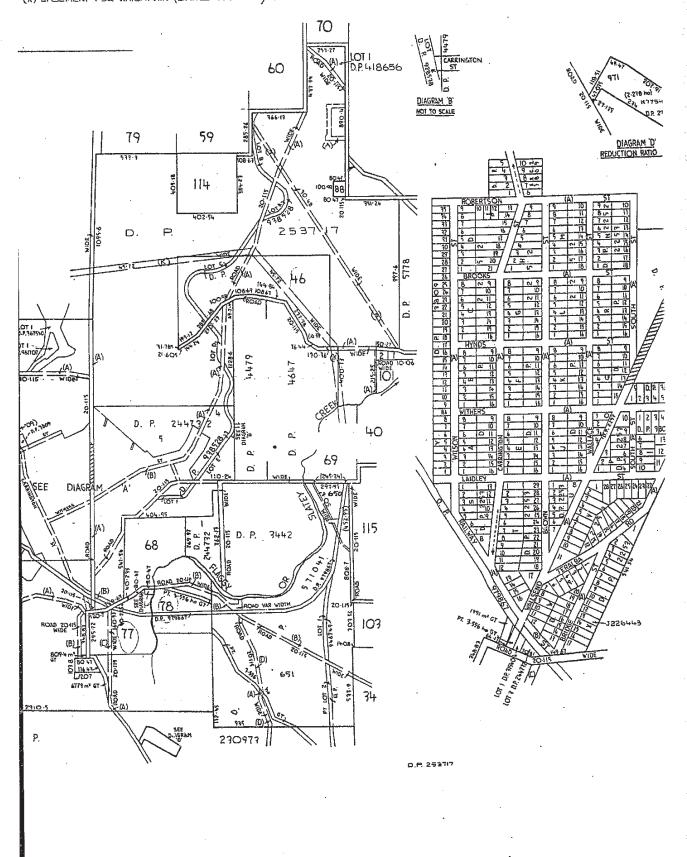
061 8781 lov

TENCIHZ VE

PLAN SHOWING LO

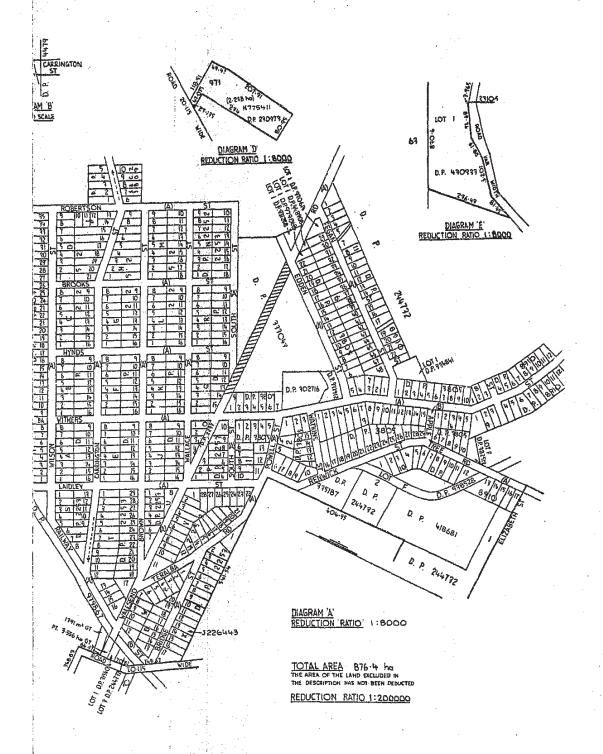
LENGTHS ARE IN METRES

(X) EASEMENT FOR WATERMAIN (LIMITED IN DEPTH) 4 WIDE - R 21198



CATION OF LAND

E IN METRES



1979M7

Reg. Gen.

	The same of the sa	1. 1.	1	1	S. T. S. S.				- No.	1-	8		* W	
	1	Capter 20	KZIIGSTACT	tas for u	\$\$435.00 \$ \$ 10 S	のできるいのできない			ステンジン	18701	(在海岸等	Sugar)	3	
		Signature of Registrar General		•										
	- 3	Sign		A)	e									
		ENTERED.		2	Reg. Gen									
		ű	-me î.n					1 e						
		₽1¥U	A Abe											
			Brown		-									
		INST RUMENT	being Lot 980 in Deposited Plan 1897(01 and J. 8. A. Brown & Abermain	54.										
			8970778m	<b>*</b>										
		HATIRA	A DEPTH	.2-1982.										
	9		NAME SELGEN	red 11				2						
	SCHEDULE (continued)	en i	or in	Registe									1.	
	:DULE (		Lot 98	,0888								·. ·		
			t being	fer 387	,							A.		
	FIRST		rds par	ov Trans										
$f_{3}$		OR	as reg	esidue 1			1					 		
		ROPRIET	guarie	a the r										
		REGISTERED PROPRIETOR	Lake Ma	regard	,									
		REGIS.	to of	9.8 7.553	1									
			nicipal	imited	,		:	-						
			the Min	eries I							No.			
			6878888 The Commoil of the Municipality of Lake Macquarie as regards part	tails Seaban Collieries Limited as reserves the residue by Transfer S070888. Registered 11-2-1982.	-						Ş			
			Тре Сол	- Seatte									*	
			55555	***************************************										
			8820288	, L										

					<b></b>	_											-				
٠.,																					
				-														-			
		CANCELLATION						- - y									,				
		CANC	_				· 						 				ļ				
												ļ. ——									
		Signature of Registrar General					CONTRACTOR OF THE PARTY.	٠,													
							No.						-			ļ					
		ENTERED	,				一方在61-4-9														
	(panu		ارنا	9	7720	05.0	*														
	SECOND SCHEDULE (continued)		Emerne Contract waterman ( limited in	ナジ	soid instrument) offection that mark	os this described shows so	50		panssi		-	1	Sit."	95			Danse.			-	
	SCHEDUI			ちのよ	HOC -	7807	in the plan here on	1701	e of Title	Vol. 17 8 25 Foi 119 dated 2 1/8/82		(a)					N 8 8	•			
	ECOND	1LARS	. 2000	2	The	oheso	Short	10182 90 m	Certificat	dated .			_	REGISTRAR GENERA			Do dated			0	CERCOAS
		PARTICULARS	apoco-	d d	1 (+2	4.5	47	\ <u>\</u>	New Pu					EGISTRAR			70	Ì			ASC BACTACA
			75	000	3	so to	L	OF 980	celled a	5 888 FO			3	ž	1 11	٠ .	this Ceed is cancelled and	288 01		}	20
			ent	S	4001	100	1000		eed is car	10 X X			9			residie	4823	88		Ø	
			COOPA	depth) as mo	loss	of the land	bundened	3	this Dee	lo y						As 10.	Vol.	Vide			
				ď	Q;	3	اكــــ				٠.										
		DATE																			
		ENT BER	80																		3
		INSTRUMENT	A21198																		
	-	URE	J. J.								-									:	
		NATURE	Transp																		
1		لبسلت	لسنسا							<u> </u>	- 5			• (	səb	od į	, 10	ъ aE	) DCI)	₹ '''' ∵.	

NOTE: ENTRIES RUCED THROUGH AND AUTHENTICATED BY THE SEAL OF THE REGISTRAR GENERAL ARE CANCELLED

37649 12.70

13482 Follago

:loV

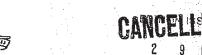
(Page 4 of 4 pages)



For Crown Grants see Schedule.

Prior Title Vol. 13482 Fol. 190





I certify that the person described in the First Schedule is the registered proprietor of the undermentioned estate in the land within described subject nevertheless to such exceptions encumbrances and interests as are shown in the Second Schedule.

Registrar General.



#### ESTATE AND LAND REFERRED TO

Estate in Fee Simple in FIRSTLY the land set out in Part A being the Schedule of Grants hereunder in the Shire of Leke Macquaric Parish of Teralba County of Forthumberland. SEDONDLY the minerals in the land set out in Part B hereunder situated as aforesaid. THIRDLY the minerals specified in Section 134 Public Works Act, 1900 in the land set out in Part C hereunder situated as aforesaid. FOURTHLY the minerals specified in Section 134 Public Works Act, 1912 in the land set out in Part D hereunder situated as a foresaid. FIFTHLY the lend below a depth of 15.24 metres from the surface of Lot 650 in Deposited Plan 571041 and Lot 980 in Deposited Plan 589701. SINTHLY the lend below a depth of 15.24 metres from the surface of Lot 3 to 32 inclusive in Deposited Plan 253717. EXCEPTING THEREOUT from the land FIRSTLY above described the roads designated (A) the strip of land formerly road hatched black the roads designated (B) to such a depth of 15.24 metres below the surface the road designated (D) to a depth of 30.45 metres below the surface the road designated (D) to a depth of 30.45 metres below the surface the land comprised in Lot 651 in Deposited Plan 571041 and Deposited Plans 2252, 2255, 3805, 3809, 8910, 250375, 244732, 253712, 30216, 313404, 333043, 353187, 367540, 38219, 44865, 44865, 44867, 44861, 44711, 450933, 448008, 505610, 589701, 923587, 931228, 931912, 934841, 938528, 946749, 961707, 970614, 99867 and 979868 and the minerals reserved by the Crown grants of Portion 78 and the grants of 809.4 square metres 1391 square metres 3035 square metres 6779 square metres and from the Minerals, SECONDLY above described those minerals specified in Section 141 Public Works Act, 1912 as regards Deposited Plan 490933.

PART B. Lots 1 to 13 inclusive of Section 1 Lots 1 to 15 inclusive of Section 7 Lots 1 to 29 Inclusive of Section 5 Lots 1 to 20 inclusive and Lots 20 to 48 inclusive of Section 6 and Lots 1 to 10 inclusive of Section 7 Lots 1 to 8 inclusive and Lots 1 to 10 inclusive of Section 1 Lots 1 to 15 inclusive PART C. Lot 1 in Deposited Plan 923587.

PART D. Lot 1 in Deposited Plan 505610 and Lots A to F inclusive in Deposited Plan 938528.

#### PART A SCHEDULE OF GRANTS

Portion	Grant Re:	terence
	Volume	Folio
78	55	136
Pr 98	909	1 46 24 25
Pr. 99	909	25
[ 46 ]	1085	161
	1085	162
101	1085	165 22 127
1391 m <sup>2</sup> GT.	3185	22
PT. 3.556 ha CT.	3291	127
809.4 m2 GT.	4619	245
6779 m2 GT.	4619	246
3035 m <sup>2</sup> GT.	5282	120

#### FIRST SCHEDULE

TROUN & A SERVICENCE CEASIAN COLLECTIVES LEMITED

#### SECOND SCHEDULE

- 1. Reservations and conditions, if any, contained in the Crown grants above referred to.
- B827988 Excement for transmission line affecting the part of the land above described shown in Deposited Plan 191859.
   F994239 F996968 G73216 G244059 G277182 G397249 G479308 G434573 G620203 G620204 G959846 and
- 6956415 Easements appurtenant to the coal and other minerals and metals in the land above
- 4. н135355 п140601 в338439 н344685 н431528 н476599 н574711 н668465 н694058 н719618 н967761 and J20871 Easements and mining rights appurtenant to the coal and other minerals and metals in the land above described.
- 5. H699007 Right of foot and carriageway affecting the part of Portion 98 above described
- designated (b) in Deposited Plan 421411.

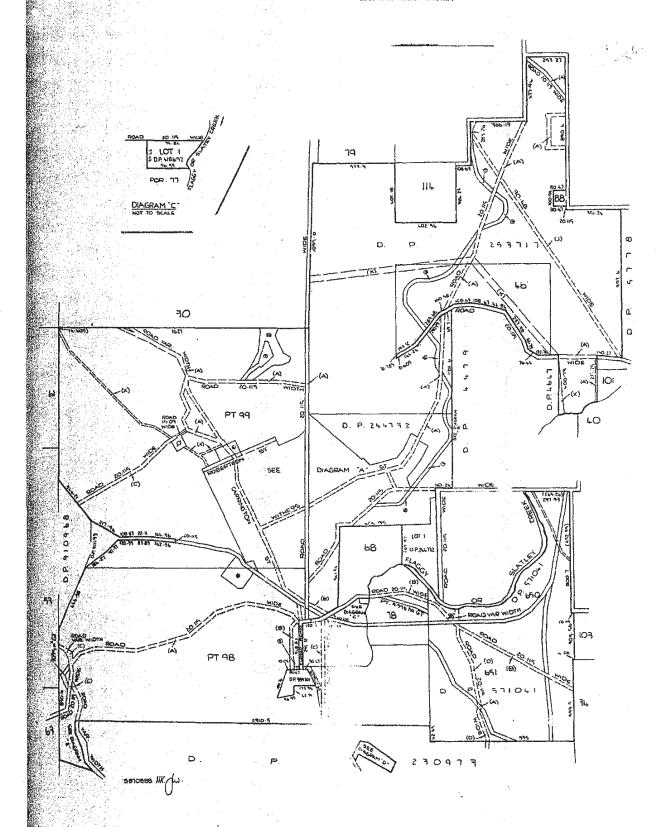
  6. J181471 Easement for transmission line affecting the part of the land above described designated (J) in plan hereon.

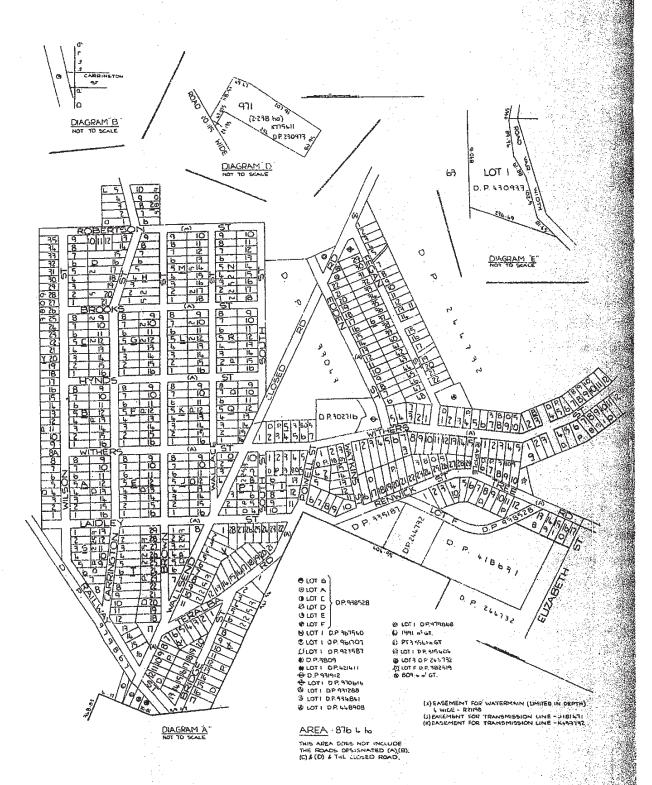
  7. J226443 and K775411 Rights to mine.
- J226443 and K?75411 Righte to mine.
   K153732 Easement for transmission line affecting the part of the land above described designated (K) in plan hereon.
   K818912 Right of way and other rights appurtenant to the coal and other minerals and metals under the land above described.
- R21198 Easement for watermain (limited in depth) affecting the part of the land above described shown so burdened in the plan hereon.



#### PLAN SHOWING LOCATION OF LAND

LENGTHS ARE IN METRES





		ما سندها	
FIRST	SCHEDUL	E (continued	3

#### REGISTERED PROPRIETOR

Registrar General

Change of Nama, Registered proprietor is now Coal & Allied Operations Pty. Limited. See DP749541.
Registered 30-11-1987.



This Deed is concelled and Certificate of Title issued.

Vol. 5523 Fol. 33 dated APR 1988



#### SECOND SCHEDULE (continued)

PARTICULARS

Registrar General CANCELLATION

WB66179 Application. Easement for pipeline affecting the part of the land above described shown so burdened in sheets 6 and 6 of D.P. 499013. Registered 15-6-1967.



NOTATIONS AND UNREGISTERED DEALINGS

September 19

NOTE: ENTRIES RULED THROUGH AND AUTHENTICATED BY THE SEAL OF THE REGISTRAR GENERAL ARE CANCELLED

#### Title Search

LEAP Legal
An Approved LPI NSW
Information Broker

LAND AND PROPERTY INFORMATION NEW SOUTH WALES - TITLE SEARCH

FOLIO: 17/849003

-----

LAND

LOT 17 IN DEPOSITED PLAN 849003
AT WEST WALLSEND
LOCAL GOVERNMENT AREA LAKE MACQUARIE
PARISH OF TERALBA COUNTY OF NORTHUMBERLAND
TITLE DIAGRAM DP849003

FIRST SCHEDULE

STATE TRANSIT AUTHORITY OF NEW SOUTH WALES

SECOND SCHEDULE (4 NOTIFICATIONS)

\_\_\_\_\_

- 1 RESERVATIONS AND CONDITIONS IN THE CROWN GRANT(S)
- 2 LAND EXCLUDES MINERALS S.141 PUBLIC WORKS ACT, 1912
- 3 N145807 EASEMENT FOR TRANSMISSION LINE VARIABLE WIDTH
  AFFECTING THE PART DESIGNATED (U) IN THE TITLE DIAGRAM
  0272535 EASEMENT NOW VESTED IN SHORTLAND ELECTRICITY
- 4 3894049 EASEMENT FOR TRANSMISSION LINE AFFECTING THE PART(S) SHOWN SO DESIGNATED (T) IN THE TITLE DIAGRAM

#### NOTATIONS

NOTE: THE CERTIFICATE OF TITLE FOR THIS FOLIO OF THE REGISTER DOES NOT INCLUDE SECURITY FEATURES INCLUDED ON COMPUTERISED CERTIFICATES OF TITLE ISSUED FROM 4TH JANUARY, 2004. IT IS RECOMMENDED THAT STRINGENT PROCESSES ARE ADOPTED IN VERIFYING THE IDENTITY OF THE PERSON(S) CLAIMING A RIGHT TO DEAL WITH THE LAND COMPRISED IN THIS FOLIO.

\*\*\* END OF SEARCH \*\*\*

UNREGISTERED DEALINGS: NIL

Coffey - Edgeworth ALSP

<sup>\*</sup> ANY ENTRIES PRECEDED BY AN ASTERISK DO NOT APPEAR ON THE CURRENT EDITION OF TITLE. WARNING: THE INFORMATION APPEARING UNDER NOTATIONS HAS NOT BEEN FORMALLY RECORDED IN THE REGISTER. ADVANCE LEGAL SEARCH PTY LTD CERTIFIES THAT THE INFORMATION CONTAINED IN THIS DOCUMENT HAS BEEN PROVIDED ELECTRONICALLY BY THE REAL PROPERTY ACT, 1900.

# **Historical Search**

LEAP Legal
An Approved LPI NSW
Information Broker

LAND AND PROPERTY INFORMATION NEW SOUTH WALES - HISTORICAL SEARCH

SEARCH DATE

21/7/2008 9:26PM

FOLIO: 17/849003

\_\_\_\_

First Title(s): OLD SYSTEM Prior Title(s): A/938528

Recorded	Number	Type of Instrument	C.T. Issue
11/5/1995	DP849003	DEPOSITED PLAN	LOT RECORDED FOLIO NOT CREATED
6/2/1998	3753057	RESUMPTION APPLICATION	FOLIO CREATED CT NOT ISSUED
6/4/1998 6/4/1998	3894049 3900469	GRANT OF EASEMENT DEPARTMENTAL DEALING	EDITION 1 EDITION 2
4/5/1998	3959265	DEPARTMENTAL DEALING	

\*\*\* END OF SEARCH \*\*\*

Coffey - Edgeworth ALSP

# **Historical Search**

LEAP Legal
An Approved LPI NSW
Information Broker

LAND AND PROPERTY INFORMATION NEW SOUTH WALES - HISTORICAL SEARCH

SEARCH DATE

21/7/2008 9:27PM

FOLIO: A/938528

----

First Title(s): SEE PRIOR TITLE(S)
Prior Title(s): VOL 12396 FOL 16

Recorded	Number	Type of Instrument	C.T. Issue
29/7/1989		TITLE AUTOMATION PROJECT	LOT RECORDED FOLIO NOT CREATED
19/9/1989		CONVERTED TO COMPUTER FOLIO	FOLIO CREATED CT NOT ISSUED
11/5/1995	DP849003	DEPOSITED PLAN	•
5/6/1995	0272535	REQUEST	
23/10/1997	3518467	DEPARTMENTAL DEALING	
5/2/1998	3753057	REQUEST	FOLIO CANCELLED
17/8/2000	7026623	DEPARTMENTAL DEALING	

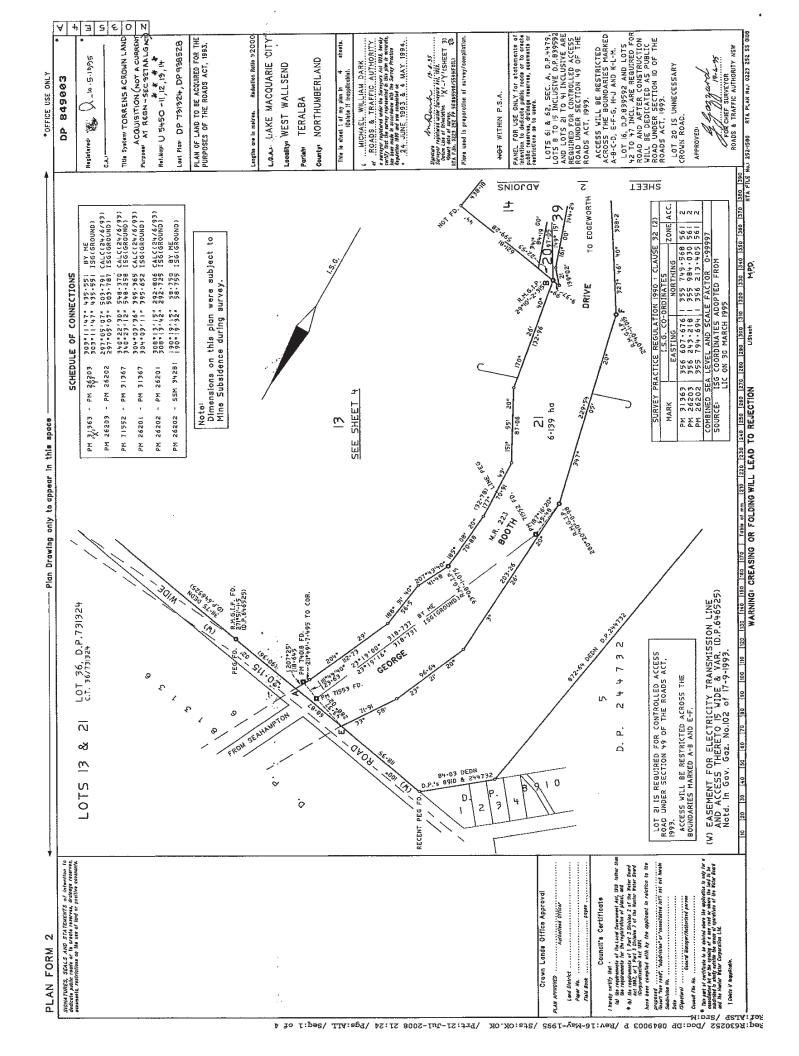
\*\*\* END OF SEARCH \*\*\*

Coffey - Edgeworth ALSP

<sup>\*</sup> ANY ENTRIES PRECEDED BY AN ASTERISK DO NOT APPEAR ON THE CURRENT EDITION OF TITLE. WARNING: THE INFORMATION APPEARING UNDER NOTATIONS HAS NOT BEEN FORMALLY RECORDED IN THE REGISTER. ADVANCE LEGAL SEARCH FTY LTD CERTIFES THAT THE INFORMATION CONTAINED IN THIS DOCUMENT HAS BEEN PROVIDED ELECTRONICALLY BY THE REGISTRAR-GENERAL IN ACCORDANCE WITH SECTION 96B(2) OF THE REAL PROPERTY ACT, 1900.

PT.13  PT.13  PT.13  PT.13  PT.13  PT.13  PT.13  PT.14  PT.15  PT.14  PT.14  PT.14  PT.14  PT.14  PT.14  PT.14  PT.14  PT.15  PT.14  PT	DP 849003 ** Registance (2.10.5.4995 **		Parish TERALBA  La. LAKE MACQUARIE CITY  Locality WEST WALLSEND  Kahibah  Rarish TERALBA	Countys for us they	POR.58	October 12
PT.13		Bland State of the	OR.III4  OR.II44  OR.	PT.13  PT	H. T. T. T. T. S.	8 8 (TT) (SEE POR.IOZ
	POR.79	Server Se	25.560)	10 1 1 1 1 1 1 1 1 1 1 1 1 1 1 1 1 1 1	270-91-81-1956 132-195 13-195 13-1959	244732 Parission Line

.



DI LOS RAMA (1) (1) (1) (1) (1) (1) (1) (1) (1) (1)	DP 849883		the is short of the place of th	L.C.A.F. LAKE MACQUARIE CITY  L. Locality: WEST WALLSEND  Pertain TERALBA  County: NORTHUMBERLAND	SHEET OF SEC FD.
21 Single 2 Single Maria DIAGRAM  22 Single Maria Single Maria DIAGRAM  23 Single Maria Single Maria DIAGRAM  24 Single Maria Single Maria DIAGRAM  25 Single Maria Single Maria Single Maria DIAGRAM  26 Single Maria Single Mari	1 62, SEC A, D.P.4479 LOT INCL. 181, SEC A, D.P.4479 93, 44 ROAD	LOTS 14,22,25,27,	LOTS 15,23 & 45 £0, D,938528.93852 LOTS 16 & 31 £0, C,938528.938528 LOTS 20 & 39 CROWN ROAD LOTS 40 & 41 COUNCIL ROAD	31/20/20/20/20/20/20/20/20/20/20/20/20/20/	D T. 19  Service To Control of the C
	10 DE Lated in Googlection with Prior Form 2  DIAGRAM  DIAGRAM  ST ST ST ST REDUCTION RATIO 11250	200 200 200 200 200 200 200 200 200 200	THE STATE OF THE SEE	12: 120 130 1 1 1 1 1 1 1 1 1 1 1 1 1 1 1 1 1	20

#### FICATE OF TITLE

Crown Grant Vol

Prior Title Vol. 2484 Fol. 79



16

Edition issued 29-3-1974

I certify that the person described in the First Schedule is the registered proprietor of the undermentioned estate in the land within described subject nevertheless to such exceptions encumbrances and interests as are shown in the Second Schedule.

ESTATE AND LAND REFERRED TO

Estate in Fee Simple in Lot A in Deposited Plan 938528 at Wallsend West in the Shire of Lake Macquarie Parish of Teralba and County of Northumberland. EXCEPTING THEREOUT the mines and deposits specified in Section 141 Public Works Act, 1912.

-PUBLIC TRANSPORT

SECOND SCHEDULE

1. Reservations and conditions, if any, contained in the Crown Grant above referred to.
2. Easement for Transmission Line created by Transfer No.M45807 affecting the

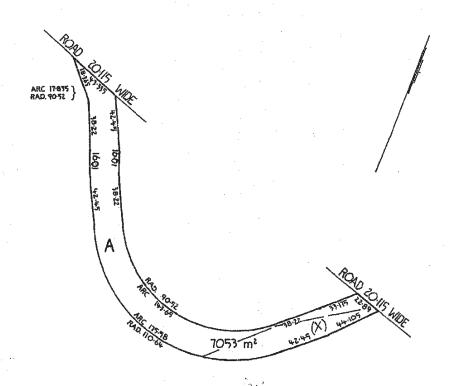
piece of land designated (X) shown in the plan hereon.

2396



#### PLAN SHOWING LOCATION OF LAND

LENGTHS ARE IN METRES



N 446185

899 141 REDUCTION RATIO 1:2000

V 666 195 AT AT		go 3	of 4 p	วกถูก	s)		-									V	»I	12	23	96	n estima l	Fol	1	6	TACTO	
-	Signature of Registrar General		ļ																							
	ENTERED								-				CANCELLATION													
	DATE					-							.5													
	INSTRUMENT												Signature of Registrar Ceneral													
	NATURE												ENTERED R													では、
FIRST SCHEDULE (continued)	REGISTERED PROPRIETOR	Wrban Transit Authority of Mew South Wales by Application V666895 Registered 13-5-1985					CANDE	~ (1/2°	// See	AUDEN	A.	SECOND SCHEDULE (continued)					- 70			SEE ALTON	01701-01-0					というは、大きなないのでは、ないでは、ないでは、ないでは、ないでは、ないでは、ないでは、ないでは、ない
	DX.	New South W											DATE													
		Authority of											INSTRUMENT													· · · · · · · · · · · · · · · · · · ·
		Transit						-		-			NATURE													

15338

91

.lo٦

.loV

### Title Search

LEAP Legal An Approved LPI NSW Information Broker

LAND AND PROPERTY INFORMATION NEW SOUTH WALES - TITLE SEARCH

FOLIO: 6/4647

SEARCH DATE TIME EDITION NO DATE ----------\_\_\_\_ 21/7/2008 9:21 PM 4 12/7/2001

LAND

LOT 6 IN DEPOSITED PLAN 4647 LOCAL GOVERNMENT AREA LAKE MACQUARIE PARISH OF TERALBA COUNTY OF NORTHUMBERLAND TITLE DIAGRAM DP4647

FIRST SCHEDULE

LAWRENCE JOHN MERNAGH

(T 7770049)

SECOND SCHEDULE (2 NOTIFICATIONS)

LAND EXCLUDES MINERALS AND IS SUBJECT TO RESERVATIONS AND CONDITIONS IN FAVOUR OF THE CROWN - SEE CROWN GRANT(S)

442276 LAND EXCLUDES MINERALS

#### NOTATIONS

NOTE: THE CERTIFICATE OF TITLE FOR THIS FOLIO OF THE REGISTER DOES NOT INCLUDE SECURITY FEATURES INCLUDED ON COMPUTERISED CERTIFICATES OF TITLE ISSUED FROM 4TH JANUARY, 2004. IT IS RECOMMENDED THAT STRINGENT PROCESSES ARE ADOPTED IN VERIFYING THE IDENTITY OF THE PERSON(S) CLAIMING A RIGHT TO DEAL WITH THE LAND COMPRISED IN THIS FOLIO.

\*\*\* END OF SEARCH \*\*\*

UNREGISTERED DEALINGS: NIL

Coffey - Edgeworth ALSP

<sup>\*</sup> ANY ENTRIES PRECEDED BY AN ASTERISK DO NOT APPEAR ON THE CURRENT EDITION OF TITLE. WARNING: THE INFORMATION APPEARING UNDER NOTATIONS HAS NOT BEEN FORMALLY RECORDED IN THE REGISTER. ADVANCE LEGAL SEARCH PTY LTD CERTIFIES THAT THE INFORMATION CONTAINED IN THIS DOCUMENT HAS BEEN PROVIDED ELECTRONICALLY BY THE REGISTRAR-GENERAL IN ACCORDANCE WITH SECTION 96B(2) OF THE REAL PROPERTY ACT, 1900.

# **Historical Search**

LEAP Legal
An Approved LPI NSW
Information Broker

LAND AND PROPERTY INFORMATION NEW SOUTH WALES - HISTORICAL SEARCH

SEARCH DATE

21/7/2008 9:30PM

FOLIO: 6/4647

----

First Title(s): SEE PRIOR TITLE(S)
Prior Title(s): VOL 1724 FOL 165

Recorded	Number	Type of Instrument	C.T. Issue
2/3/1989		TITLE AUTOMATION PROJECT	LOT RECORDED FOLIO NOT CREATED
4/12/1990		CONVERTED TO COMPUTER FOLIO	FOLIO CREATED CT NOT ISSUED
26/3/1993	1215226 🗸	TRANSMISSION APPLICATION	EDITION 1
22/12/1993	1899393	TRANSFER	EDITION 2
12/7/1999	5977388	TRANSMISSION APPLICATION	EDITION 3
12/7/2001	7770049	TRANSFER	EDITION 4

\*\*\* END OF SEARCH \*\*\*

Coffey - Edgeworth ALSP

/Req: B446394

/Doc: DL I215226 /Prt: 22-Jul-2008







#### TRANSMISSION APPLICATION

SECTION 93, REAL PROPERTY ACT, 1900 (See Instructions for Completion on back of form)

of	<b>D</b> /
\$	n /

DESCRIPTION
OF LAND
Flote (a)

	LAND of which deceased is registered proprietor	
Torrens Title reference	If Part Only, Delete Whole and Give Details	Location
VOLUME 1724 FOLIO 165	WHOLE	ESTELLVILLE
NOW BEING 6/4647.		

REGISTERED DEALING Note (b)

	rever' wouldwar' ou organize a union assessment a figure from the contract of										
Type of Dealing	Registered Number	Forrens Title Reference	Location								
MERLE ELLEN GERKE											

DECEASED REGISTERED PROPRIETOR Note (c)

Note (d)

(the abovenamed DECEASED) is registered as proprietor of the land above described abovementioned registered dealing The APPLICANT

APPLICANT Note (e)

OFFICE USE ONLY JOHN COOK ATTWATER of 42 King Street, Newcastle, Solicitor

ENTITLEMENT Note (f) and (j) being entitled as Executor

of the will/estate of the abovenamed deceased

Letters of Administration No

102083/93

of whose will was of whose estate were granted on

TA

22/2/1993

to JOHN COOK ATTWATER

Note (d)

hereby applies to be registered as proprietor of the estate or interest of the said deceased in the land above described.

DATE 2nd March, 1993

I hereby certify this application to be correct for the purposes of the real Property Act, 1900

Name of Wilness (SLOCK LETTERIS)

4 - 2 KING ST NEWCASZE

CT SIGHTED CANC. & RET.

JUSTICE DE THE PEACE

Signature of Applicant

TO BE COMPLETED LODGED BY Notes (g) and (h) OFFICE USE ON

EXECUTION Note (g)

אדץ ט	KTU SEU		(A) SEC (C)	ст	PROBATE No AND/OR OTHER	DATE OF DEA		
1	]	<b>L. J.</b> I	CANE & CO.		102083	9.6.92	Herewith.	
الفر	Rot AT	T-GE	RKE				In L.T.O. with	
	Delivery B						Produced by	
¥LY	Checked	Passed	REGISTERED19	Secon Directi				-
	Signed	Extra Fee		Deliver Directi				

	0257 /Doc:DL 5977388 /Rev:16-Jul-19: P /Src:M	99 /Sts:SC.OK	/Prt:21-Jul-2008 21:31 /Pgs:ALL /Seq:1 of 3
• !	97-03TA		NSMISSIC 3977300Q , PLICATIO MIMILIMINIMI
			on 93 Real Property Act 190
			Office of State Revenue use only
		,	
(A)	LAND	·····/	
(13)	Show no more than 20 References to Title.	Fol: 6/4	io Identifier 647
(B)	REGISTERED DEALING If applicable.		
(6)	-		
(C)	LODGED BY	L.T.O. Box	Name, Address or DX and Telephone  GALLOWAY & CO.
		081	Phone: (02) 9233 1011 Fax: (02) 9232 6491 DX 340, SYDNEY L.T.O. Belivery 28A
		COR	REFERENCE (max. 15 characters): Kankin - M- Derm
(D)	DECEASED REGISTERED PROPRIETOR	EDM	UND JOHN NASH MCDERMOTT
(E)	APPLICANT		
		TA	GEORGE THOMAS NEWTON & COLETTE MARY SHORTHOUSE
(F)	I, the Applicant, being entitled as	cutors	of the will/estate of the Deceased Registered Proprietor (who
			Probate/Letters of Administration No104362/.99 granted rgeThomasNewton&ColetteMaryShorthouse
			st of the Deceased Registered Proprietor in the Land/Registered Dealing
, -	specified above.		t 1900. DATE 6.7.1999
(G)	Certified correct for the purposes of the Signed in my presence by the Applicant	Real property Ac George Th who is personall	omas newton
			y known to me.  G. I Muslim
	Signstate of Witness  KATHLEEN 60	<u> </u>	<b>U</b>
	KATHLEEN 60.  Name of Witness (BLOCK LETTERS	eman	
	III VICTORIA AU	E MORTI	OALE Signature of Applicant
	EVIDENCE SIGHTED & RETURNED (office u	ise only)	CHECKED BY (office use only)

Req:R630257 /Doc:DL 5977388 /Rev:16-Jul-1999 /Sts:SC.OK /Prt:21-Jul-2008 21:31 /Pgs:ALL /Seq:2 of 3 Ref:ALSP /Src:M CONSENT OF EXECUTOR OR ADMINISTRATOR (H) I, ...... Executor of the will /Administrator of the estate of the Deceased Registered Proprietor, hereby consent to this application. Signature of Witness Name of Witness (BLOCK LETTERS) Signature of Executor/Administrator Address of Witness INSTRUCTIONS FOR COMPLETION STAMP DUTY: If the Applicant is a devisee, beneficiary, next-of-kin or otherwise beneficially entitled or if the Deceased Registered Proprietor died prior to 31 December 1981 the application must be presented to the Office of State Revenue prior to jodgment at the Land Titles Office. The Application must be completed clearly and legibly in permanent, dense, black or dark blue non-copying ink. If using a dot-matrix printer the print must be letter-quality. Do not use an eraser or correction fluid to make alterations: rule through rejected material. Initial each alteration in the lefthand margin. If the space provided at any point is insufficient, you may annex additional pages. These must be the same size as the form; paper quality, colour. etc, must conform to the requirements set out in Land Titles Office Information Bulletin No. 19. All pages of any annexure must be signed by the person executing the Application and any attesting witness. The following instructions relate to the marginal letters on the application. (A) IAND Show the relevant Reference to Title. If there are more than 20 show none in this panel. Place ALL of them on an annexure (see 3 above) with 20 per sheet. (B) REGISTERED DEALING Show the registration number of any lease, mortgage or charge in regard to which the Applicant is applying to be registered as a proprietor. This section relates to the person or firm lodging the Application at the Land Titles Office. Reference (max. 15 characters) This is optional. Any slashes, dots, blank spaces, etc, will be counted as characters. (D) DECEASED REGISTERED PROPRIETOR Show the name in full. Address and occupation need not be shown. (E) APPLICANT Show the name in full. Address and occupation negd not be shown. (F) WILL/ESTATE, etc. Amend "will/estate", "Probate/Letters of Administration" and "Land/Registered Dealing" as appropriate. In the relevant spaces show the capacity (executor, devisee, etc) in which the Applicant is entitled to apply, the number and date of grant of the Probate or Letters of Administration pursuant to which the application is made, and the name of the person to whom the grant was made. (G) EXECUTION General The application must be executed by or on behalf of the Applicant. By the Applicant Personally The application must be signed in the presence of an adult witness who is not an Applicant and who knows the party executing personally. The witness should complete the appropriate section of the application. By the Applicant's Attorney / The Power of Attorney must be registered in the General Register of Deeds at the Land Titles Office. The execution should take the form, "AB by her attorney XY [full name] pursuant to Power of Attorney Book 1234 Number 567". Under Authority If the application is made pursuant to any statutory, judicial or other authority, except a Power of Attorney (see above), the nature of the authority should be disclosed. By a Corporation under Seal The execution should include a statement that the seal has been properly affixed, for example, "... pursuant to a resolution of the board of directors ...". Alternatively, all those attesting the affixing of the seal must state their position in the corporation. (H) CONSENT OF EXECUTOR OR ADMINISTRATOR

The completed Application must be lodged by hand at the LAND TITLES OFFICE, Queen's Square, Sydney, together with the Certificate of Title, the probate or letters of administration (or a copy thereof certified by a solicitor to be a true copy) and a completed Notice of Sale.

If you have any questions about filling out the form, please call 228-6666 and askfor our Customer Services Branch.

This is required only where the Applicant claims to be entitled other than as executor, administrator or trustee.

пДп

Annexure to Transmission Application

Signed in my presence by the Applicant Colette Mary Shorthouse who is personally known to me:

6. M. Shorthause
Signature of Applicant

Signature of Witness

CARRY Roy SUDDANO USTE Name of Witness BLOCK LETTERS

21 Curity WE PNOIMAL.
Address of Witenss

### **Title Search**

LEAP Legal
An Approved LPI NSW
Information Broker

LAND AND PROPERTY INFORMATION NEW SOUTH WALES - TITLE SEARCH

FOLIO: 7/4647

\_\_\_\_

LAND

LOT 7 IN DEPOSITED PLAN 4647

LOCAL GOVERNMENT AREA LAKE MACQUARIE
PARISH OF TERALBA COUNTY OF NORTHUMBERLAND
TITLE DIAGRAM DP4647

FIRST SCHEDULE

\_\_\_\_\_

STEPHEN ANDREW KING KATRINA DIANNE KING AS JOINT TENANTS

(T I751636)

SECOND SCHEDULE (3 NOTIFICATIONS)

- 1 LAND EXCLUDES MINERALS AND IS SUBJECT TO RESERVATIONS AND CONDITIONS IN FAVOUR OF THE CROWN SEE CROWN GRANT(S)
- 2 448301 LAND EXCLUDES MINERALS
- 3 AC391315 MORTGAGE TO COMMONWEALTH BANK OF AUSTRALIA

NOTATIONS

UNREGISTERED DEALINGS: NIL

\*\*\* END OF SEARCH \*\*\*

Coffey - Edgeworth ALSP

<sup>\*</sup> ANY ENTRIES PRECEDED BY AN ASTERISK DO NOT APPEAR ON THE CURRENT EDITION OF TITLE. WARNING: THE INFORMATION APPEARING UNDER NOTATIONS HAS NOT BEEN FORMALLY RECORDED IN THE REGISTER. ADVANCE LEGAL SEARCH PTY LTD CERTIFIES THAT THE INFORMATION CONTAINED IN THIS DOCUMENT HAS BEEN PROVIDED ELECTRONICALLY BY THE REGISTRAR-GENERAL IN ACCORDANCE WITH SECTION 968(2) OF THE REAL PROPERTY ACT, 1900.

# **Historical Search**

LEAP Legal
An Approved LPI NSW
Information Broker

LAND AND PROPERTY INFORMATION NEW SOUTH WALES - HISTORICAL SEARCH

SEARCH DATE

21/7/2008 9:32PM

FOLIO: 7/4647

-----

First Title(s): SEE PRIOR TITLE(S)
Prior Title(s): VOL 1745 FOL 83

Recorded	Number	Type of Instrument	C.T. Issue
2/3/1989		TITLE AUTOMATION PROJECT	LOT RECORDED FOLIO NOT CREATED
12/2/1991		CONVERTED TO COMPUTER FOLIO	FOLIO CREATED CT NOT ISSUED
20/9/1993	I657785	NOTICE OF DEATH	EDITION 1
28/10/1993 28/10/1993	I751636 I751637	TRANSFER MORTGAGE	EDITION 2
19/6/2006 19/6/2006	AC391314 AC391315	DISCHARGE OF MORTGAGE MORTGAGE	EDITION 3

\*\*\* END OF SEARCH \*\*\*

Coffey - Edgeworth ALSP

<sup>\*</sup> ANY ENTRIES PRECEDED BY AN ASTERISK DO NOT APPEAR ON THE CURRENT EDITION OF TITLE. WARNING: THE INFORMATION APPEARING UNDER NOTATIONS HAS NOT BEEN FORMALLY RECORDED IN THE REGISTER. ADVANCE LEGAL SEARCH PTY LTD CERTIFES THAT THE INFORMATION CONTAINED IN THIS DOCUMENT HAS BEEN PROVIDED ELECTRONICALLY BY THE REGISTRAR-GENERAL IN ACCORDANCE WITH SECTION 96B(2) OF THE REAL PROPERTY ACT, 1900.

**B97** 

/Req: B446395 /Doc: DL I751636 /Prt: 22-Jul-2008







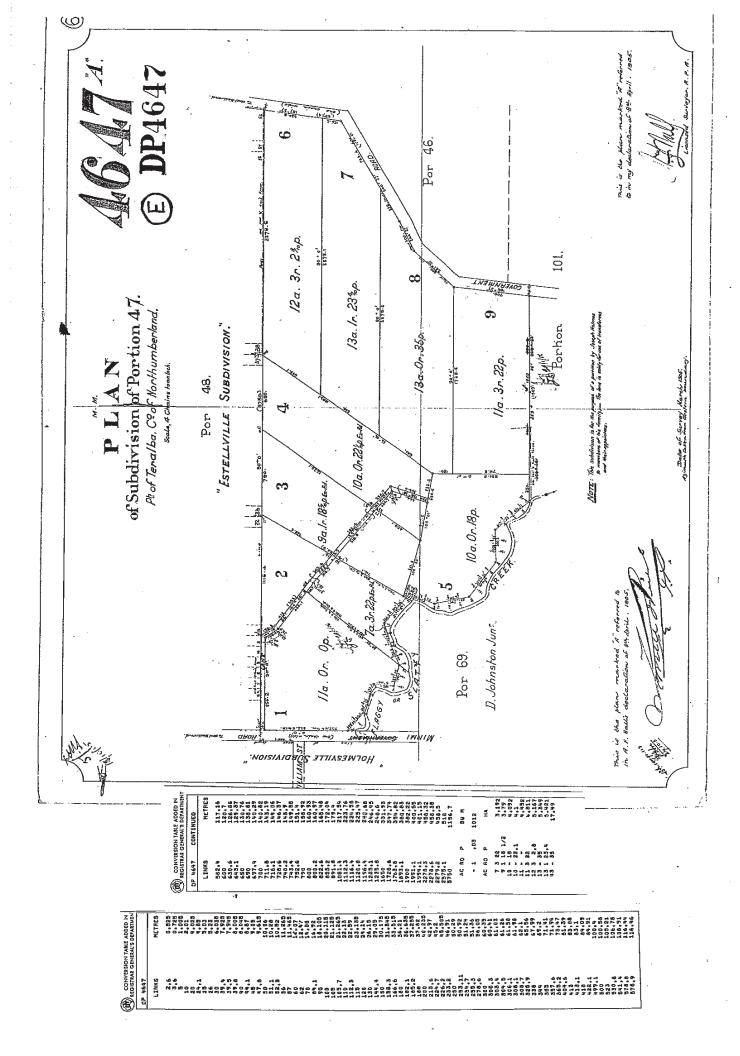


(A)	Show no more than 20 References to Title. If appropriate, specify the share transferred.	FOLIO IDENTIFIER At: 7/4647 Ph: TERALBA Co: N/LAND	
(8)	LODGED BY	Name, Address or DX and Telephone  COMMONWEALTH BANK OF AUSTRALIA BRANCH LENDING SUPPORT BRANCH LENDING DX 1020 REFERENCE (max. 15 characters): 283692202 5	
(C)	TRANSFEROR	ESMA MAY LATTA	
(D) (E)	acknowledges receipt of the consideration and as regards the land specified above transubject to the following ENCUMBRANCE	ansfers to the transferee an estate in fee simple	
(F)	STEPHEN ANDREW KING and KATRINA DIANNE KING of 9 Dorset Close, Edgeworth		
(H)	We certify this dealing correct for the purposition of the purposition of the transferor with the signature of Witness  Acide Marry Day  Name of Witness (BLOCK LETTE  MOSSI Heads  Address of Witness	J. CRS)	
	Signed in my presence by the transferee w		
	Signature of Witness  Name of Witness (BLOCK LETTE		
	Address of Witness	Signature of Transferec	

INSTRUCTIONS FOR FILLING OUT THIS FORM ARE AVAILABLE FROM THE LAND TITLES OFFICE

CHECKED BY (office use only)

5.1



Thus is the plan marked "A' rete to in my declaration of 8th April.

24941 (3

PLAN OF POPTION 47.

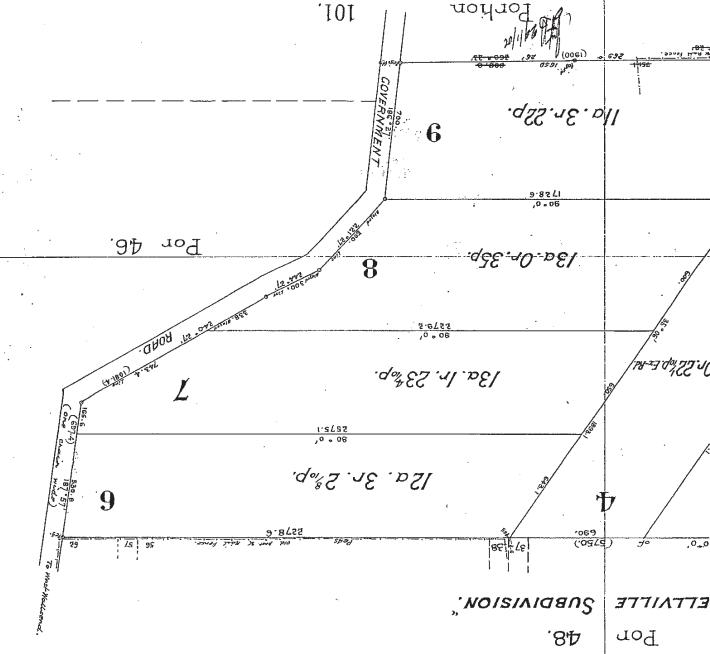
IVISION OF MONTHUMBERIAND.

Scale, 4 Chains boanneh.

Scale, 4 Chains boanneh.

· sastnioggesist bo

esondotines of his forming the land of a soldy forms of the presences of the forming of the form



In A. F. Halls declaration of 8th April. 1805 the plan marked A referred to end their appointees. de to sedund sur sor si noisinipaus suff : ALON 11/0.35.2 "nul notendol.[ .981.70.001 Por 69. DE/-4422.76.45 10a.0r.BZ%p.Ez-ka ,0\_06 Zang ESTELLVILLE '8b Toop Scale, A Chains toans. 3 L+9+ da Pi of Teralba, Cook Norti A To noisivibdue To L L A I

10/1/2/

Appendix D

**Aerial Photographs** 






drawn	EJR
approved	
date	06/01/09
scale	NTS
original size	A4



client:	GEOLink Pty Ltd		
project:			
Edgeworth Local Environment Plan			
title:	tle: 1983 AERIAL PHOTOGRAPH		
DEPARTMENT OF LANDS, RUN 10			
project no	project no: GEOTWARA20544AC   figure no: 2009		





drawn	EJR
approved	
date	06/01/09
scale	NTS
original size	A4



client: GEOLink P	t: GEOLink Pty Ltd	
project:		
Edgeworth Local Env	rironmental Plan	
title: 1993 AERIAL PHOTOGRAPH DEPARTMENT OF LANDS, RUN 11		
project no: <b>GEOTWARA20544AC</b>	figure no: 1993	





drawn	EJR
approved	
date	06/01/09
scale	NTS
original size	A4



client:	GEOLink Pty Ltd	
project:	project:	
	Edgeworth Local E	nvironment Plan
title:	e: 1983 AERIAL PHOTOGRAPH	
	DEPARTMENT OF LANDS, RUN 10	
project n	o: GEOTWARA20544AC	figure no: 1983






drawn	EJR
approved	
date	06/01/09
scale	NTS
original size	A4



client:	GEOLink Pty Ltd	
project:  Edgeworth Local Environmental Plan		
title: 1974 AERIAL PHOTOGRAPH DEPARTMENT OF LANDS, RUN 5		
project no: GEOTWARA20544AC figure no: 1974		figure no: 1974





drawn	EJR
approved	
date	06/01/09
scale	NTS
original size	A4



client:	GEOLink Pty Ltd	
project:	Edgeworth Local Env	vironmental Plan
title: 1966 AERIAL PHOTOGRAPH		
DEPARTMENT OF LANDS, RUN 4N		
project no	: GEOTWARA20544AC	figure no: 1966





drawn	EJR		
approved			
date	06/01/09		
scale	NTS		
original size	A4		



client:	lient: GEOLink Pty Ltd				
project:					
Edgeworth Local Environmental Plan					
title:					
DEPARTMENT OF LANDS, RUN 4N					
project no	CE GEOTWARA20544AC	figure no: <b>1954</b>			

Appendix E

**Site Photos** 



Photo 1: General bushland conditions (Optus optic fibre marker is visible)



Photo 2: Rubbish scattered near George Booth Dr near two powerline corridors at northern end of site



Photo 3: Rubbish scattered near George Booth Dr near two powerline corridors at northern end of site



Photo 4: Truck dumping water onto site near George Booth Dr and powerline corridor



Photo 5: Rubbish dumped in former quarry area



Photo 6: Rubbish dumped in former quarry area



Photo 7: Rubbish dumped in former quarry area



Photo 8: Former quarry area



Photo 9: Former quarry area



Photo 10: Rubbish dumped in former quarry area



Photo 11: Looking east into site from Government Road, shows general bushland conditions



Photo 12: Lots 6 and 7 (residential lots) on Government Road



Photo 13: View to north along a powerline corridor



Photo 14: Burnt out car on track on east portion of site



Photo 15: Old petrol jerry can on east portion of site



Photo 16: Remains of a couch and fire on south-east portion of site



Photo 17: Rubbish on powerline corridor at central-northern end of site